93.00 E HRC 42

RESEARCH SECTION LIBRARY

## THE

HRC 42

EFFECTS OF A

CHNNNEL RELOCATION PROJECT DN THE ECOSYSTEM DE LITTLE SUGAR CREEK

BENTON COUNTY, ARKANSAS

RESEARCH SECTION LIBRARY

# THE EFFECTS OF A CHANNEL RELOCATION PROJECT ON THE ECOSYSTEM OF LITTLE SUGAR CREEK Benton County, Arkansas FHWA/AR-80/002842



TECHNICAL REPORT STANDARD TITLE PAGE

A/AR-80/002 & 42	2. Government Accessio	on No. 3.	3. Recipient's Catalog No.								
4. Title and Subtitle Project on the Ecosystem of County, Arkansas	ocation	<ol> <li>Report Date</li> <li>Performing Organization Code</li> </ol>									
7. Author(s) Robert E. Tyler	.8.	8. Performing Organization Report No.									
P.O. Box 2261	Arkansas State Highway and Transportation Dept.										
12. Sponsoring Agency Name and Address ARKANSAS STATE HIGHWAY AN P.O. BOX 2261 LITTLE ROCK, ARKANSAS 72203	ARKANSAS STATE HIGHWAY AND TRANSPORTATION DEPT. P.O. BOX 2261										
15. Supplementary Notes This projec Research Center, the Arka Administration.	t was a joint nsas Highway a	venture of the nd Trans. Dept.	Arkansas Wat and the Fede	er Resources eral Highway							
	Abstract The widening of U.S. 71 in Northwest Arkansas required that the Arkansas State Highway and Transportation Department relocate a por-										
tion of the channel of											
project, in which carefy habitat were an integral											
fects monitored. It was	s discovered th	nat the planned	channel relo	cation							
had little total effect ently recovered very rap											
	itants was nearly total. This type of channel construction, rather										
than channelization, is recommended for environmentally sensitive pro-											
<ul> <li>17. Key Words</li> <li>Ecosystem Effects, Chann</li> <li>Relocation</li> </ul>	3. Distribution Statement NO R	ement NO RESTRICTIONS									
UNCLASSIFIED	(of this page) D	21. No. of Pages	22. Price								

Form DOT F 1700.7 (8-69)

Į

TABLE OF CONTENTS

CONTRIBUTING AUTHORS	2
ABSTRACT	3
ACKNOWLEGMENTS	4
INTRODUCTION	5
ALGAL STUDIES	7
INVERTEBRATE STUDIES	17
MAMMALIAN POPULATIONS	25
VASCULAR PLANTS AND VEGETATION TYPES	35
FISH POPULATION CONFIGURATION	58
WATER CHEMISTRY	63
CONCLUSIONS AND DICUSSION	78

# CONTRIBUTING AUTHORS

Richard Meyer, Ph.D., University of Arkansas Wayne Poppe, Ph.D., University of Arkansas Calvin Ed White, Ph.D., University of Arkansas Al Peterson, University of Arkansas Eugene Schmitz, Ph.D., University of Arkansas John McCraw, University of Arkansas

## ABSTRACT

The widening of U.S. 71 in Northwest Arkansas required that the Arkansas State Highway and Transportation Department relocate a portion of the channel of the Little Sugar Creek. A channel relocation project, in which careful channel construction and provisions for habitat were an integral part of the plan; was carried out and the effects monitored. It was discovered that the planned channel relocation had little total effect on any parameter studied. The creek apparently recovered very rapidly and repopulation of the systems inhabitants was nearly total. This type of channel construction, rather than channelization, is recommended for environmentally sensitive projects where a stream alteration is unavoidable.

#### ACKNOWLEDGEMENTS

- This project was jointly funded by the Arkansas Water Resources Research Center, University of Arkansas and the Arkansas State Highway and Transportation Department in conjunction with the Federal Highway Administration.
- The author greatfully acknowledges the University of Arkansas Botany and Bacteriology Department for the use of laboratory facilities and equipment.

Robert Kessinger, Chief of the Research Section, Arkansas Highway and Transportation Department, for encouragement and administrative assistance.

Dr. Robert Babcock for project direction and a tremendous amount of administration.

#### INTRODUCT'ION

Little Sugar Creek is a tributary of Elk River, Missouri, and drains a large area west, northwest, north, and northeast of Bentonville. The headwaters are in the region enclosed by Blansett, Rich, Humphrey, and Radcliff Mountains in the northeast area of Benton County (Branner, 1891). From its headwaters the stream flows through a narrow valley bordered on the north and south at frequent intervals by steep limestone bluffs. The creek has a general west course for 15 miles and then flows north-northwest to the Missouri border. The rock strata found along the course of Little Sugar Creek are predominantly limestone bluffs and chert with some sandstone and shale. Major tributaries to Little Sugar Creek are Spanker Creek, McKissick reek, Tanyard Creek, and Pinion Creek. The latter tributary is dry except when spring rains cause a minor flow (Van Kirk, 1962).

The widening of 7.5 miles of the two-lane U.S. 71, beginning at Bella Vista and ending at the Missouri State Line, necessitated the relocation of the stream channel of the Little Sugar Creek for 700 feet at one point and 2,200 feet in another. The former channel of the creek was utilized as much as possible. In identifying the environmental impacts of the widening, it became apparent that there was not sufficient room for the roadway between the existing scenic bluffs on one side and Little Sugar Creek on the other.

The limestone bluffs are considered to be of both archeological and aesthetic significance. Aboriginal natives used the overhanging bluffs for shelter and as semi-permanent residences. Artifacts from his occupation have been found beneath the bluffs and studied by

the Arkansas Archeological Survey.

In conjunction with the U.S. Department of the Interior, Arkansus Game and Fish Commission and residents of Bella Vista, it was decided that Little Sugar Creek could be relocated in such a manner that the impact to its ecosystem would be minimized and that this would be more desirable than destroying the limestone bluffs.

After deciding that the channel of Little Sugar Creek would be relocated, plans were made to create habitat in the new creek channel to alleviate as many of the destructive effects of stream moving as possible. Some of the methods used included the incorporation of meanders to maintain stream length and add some flow diversity, the planting of trees to assist in reclaiming lost streamside vegetation, he placing of a digger log to replace and maintain a pool and the moving of some large boulders from the old channel to the new one to provide some similar characteristics of the old channel in the constructed channel.

Past studies on artifically induced channel alterations indicat() that the effects of the alteration depend on the type and amount of change in the stream structure that is induced by the type of channelization utilized. Channelization not only affects the life in the area of the stream that is channelized, but also the upstream and downstream ecosystems (Patrick, 1973). For these reasons and others, stream alterations are a popular source of controversy.

The parameters studied for this project were water chemistry (pH, conductivity, dissolved oxygen, temperature, turbidity, NO<sub>3</sub>, iO<sub>2</sub>, alkalinity, suspended solids and PO<sub>4</sub>), algae, invertebrates, streamside vegetation, fish and mammals.

## ALGAL STUDIES (Periphyton and Phytoplankton)

The purpose of this section is to contribute to our knowledge of the periphyton (attached) and planktonic (free-floating) algal community of Sugar Creek which runs through Bella Vista, Arkansas. This investigation is concerned with an area of just above Lake Bella Vista to a point just below the last site of channel relocation. The study consisted of qualitative seasonal collections taken between June 3, 1975 and May 1, 1977. Samples were collected above, below and at major sites of construction throughout the investigation.

## Site Description

Station 1-clear, slow moving water with a pebble-small stone basin. The stream is bounded by a pasture on one side and un unmanaged meadow on the opposite side.

Station 2-is located below the Lake Bella Vista Dam overflow. This station is characterized by jagged rocks, with swift, often turbid water present. The stream is bounded by the roadside on the west and by a meadow on the east.

Station 3-originally was a slow moving pool. During the construction project this area was changed to a raceway which extended from Station 2 to Station 4. The stream bottom was composed chiefly of small stones and pebbles. The banks consist of a highway retainer wall to the west and a meadow to the east.

Station 4-construction altered this station from a moderately deep pool to a shallow pebble bottom raceway. There appears to be a good deal of disturbance in this area caused by campers (wading, etc.).

The stream is banked by campgrounds to the east and by the highway to the west.

Station 5-is a deep slow moving organically rich pool. This station is shaded throughout the summer. Leaf litter is commonly found in this area throughout the year. Trees and other vegetation are present on the banks in this area with the highway to the west and the campgrounds to the east.

Station 6-is located just below the site of the new bridge on Highway 71. The stream characteristics appeared unstable at this station due to floods, construction in the area, and construction of the golf course adjacent to the area. This area was altered from a shaded deep pool to a wide shallow pool and a narrow raceway. The stream is composed of small stones and pebbles in this area. It is presently bounded by an established golf course to the north and a newly developed golf course to the south.

Station 7-is located at the initiation point of channel relocation. This station site is identical to McCraw (1974) Station SC-1. The riffle area is located below a long pool which extends upstream several hundred yards. The stream basin is composed of pebbles. The stream is banked by the golf course with a portion of the bank riprapped.

Station 8-has been altered considerably due to rock removal in the stream bed by Bella Vista workers. This station is identical to McCraw (1974) Station SC-3. This station is presently characterized by a wide riffle area which receives water from a pool that extends from the riffle area at Station 7. The station is banked on the east by the highway and on the west by the golf course. The stream bed

is composed of pebbles and small rock which is continually being removed by Bella Vista workmen.

Qualitative algal collections consisted of rock and vegetation scrapings and plankton tows. Samples were preserved and identified to the species level when possible. Diatoms were identified to the genus level due to the extensive time required for specific identification. Many other organisms such as <u>Spirogyra</u>, etc. require sexual stages for specific identification. Still others can be forms unidentifiable due to lack of sufficient numbers, senescent cells or environmental growth forms. Samples were collected from each station from June 3, 1975 to May 1, 1977. Emphasis was placed on Stations 7 and 8 where major construction of rechannelization took place. The abbreviated distance span of the project limited the variability observed between any two pools or riffle areas.

In general, the algal genera observed were present before and after construction, without an observed shift in community composition directly due to the construction project. There were changes from station to station during any one sample date due to the nature of the station, i.e. pool or riffle. A shift in community structure was observed at those stations where the stream bed characteristics changed during the 3 year sampling regime. This shift was in part due to construction but flooding played a role in these shifts also. This is not to imply that the stream quality was altered, but rather that a shift in stream bed characteristics occurred, as one might expect. This same sort of shift can be observed in natural situations during

times of floods and low flow.

A large percentage of the periphyton present consisted of diatoms. Some attached green algae were noted, but their numbers and diversity were considerably less than that of the diatom community. A limited number of blue-green algae were also present in the periphyton commun-The rheoplanktonic portion of the algal community consisted ity. chiefly of green algae and diatoms. A limited number of desmids and cryptomonad algae were also observed in the plankton. There was no attempt made at enumeration of the algae in this system due to the lack of a good quantative measurement for periphyton. Actual observations however, revealed that diatoms were the greatest in number and diversity of all groups present within the stream, with green and blue green algae of secondary importance. The number of genera of Bacillariophyceae was generally less than the chlorophyceae, but the specific diversity was greater among the Bacillariophyceae. The diatom genera were always commonly found on stones, but were particularly obvious during the winter and early spring months when large filaments of Melosira developed in small backwash areas. A species of Oscillatoria was generally observed in association with Melosira during those periods. The chlorophyceae were present during each collection but were most numerous, in relative terms, during the summer months. In the following tables the algal genera are listed by sample date, with Stations 7 and 8 included in each set. The flow characteristics of each station changed at least once throughout the duration of this project. For this reason, as well as the natural seasonal succession, it would be impossible to validly compare or contrast samples collected

10

at any one station throughout time. The point of the algal collections, rather, was to monitor and report on permanent community decimation or alteration due to construction practices.

Turbidity and accompanying decline in community abundance was occasionally observed, but prolonged effects were not evident. Community structure remained relatively stable.

The effects of construction activities appeared to be similar to those produced by flooding and natural changes in stream position. It is in the opinion of this investigator that seasonal effects played the greatest role in *community* structure, in both change and development.

June 3, 1975

.

Bacillariophyceae Navicula spp. Cymbella spp. Meridion spp. Diatoma spp. Cyclotella spp. Eunotia spp. Stauroneis spp. Nitzschiza spp. Surirella spp. Gomphonema sp. Frustulia spp. Synedra spp. Cocconeis spp.

Chlorophyceae Actinastrum sp. Scendedesmus armatus S. longus S. quadricuada S. dimorphus S. abundans Chlamydomonas spp. Pediastrum duplex Gongrosira sp. Spirogyra sp. Hydrodictyon sp. Ulothrix sp. Cladophora glomerata Rhizoclonium sp. Cosmarium spp. Closterium spp.

## Cyanophyceae Oscillatoria spp. Spirulina sp.

Pyrrhophyceae Peridinium

## July 28, 1975

Bacillariophyceae Navicula spp. Cymbella spp. Frustulia spp. Synedra spp. Eunotia spp. Meridion spp. Diatoma spp. Stauroneis spp. Gyrosigma sp.

Chlorophyceae Scenedesmus bijuga S. dimorphus S. abundans S. quadricauda Hydrodictyon sp. Spirogyra sp. Cosmarium spp. Closterium spp. Cladophora glomerata Rhizoclonium sp. Gloecystis sp. Gongrosira sp. Ankistrodesmus sp.

Cyanophyceae Oscillatoria spp. Microcystis sp.

#### September 8, 1975

Bacillariophyceae Navicula spp. Synedra spp. Frustulia spp. Eunotia spp. Diatoma spp. Meridion spp. Cyclotella spp. Cocconeis spp. Stauroneis spp. Gomphonema spp. Gyrosigma sp.

Chlorophyceae Ankistrodesmus sp. A. convulutus Scenedesmus abundans S. dimorphus S. longus S. Bijuga Spirogyra sp. Hydrodictyon sp. Rhizoclonium sp. Cladophora glomerata Ulcthrix sp. Oedogonium sp. Actinastrum sp. Pediastrum tetras P. duplex Gloecystis ampla Cosmarium spp. Closterium sp. Gongrsira sp.

Cyanophyceae Nostoc sp. Oscillatoria spp.

Cryptophyceae Cryptomonas sp.

Euglenophyceae Trachelomonas sp. January 30, 1976

Bacillariophyceae Navicula spp. Synedra spp. Surirella spp. Nitzschia spp. Cocconeis spp. Melosira granulata Melosira sp. Diatoma spp. Stauroneis spp. Cymbella spp.

Chlorophyceae Ulothrix sp. Cladophora glomerata Rhizoclonium sp. Oedogonium sp. Scenedesmus bijuga Pediastrum duplex P. simplex Staurastrum sp. Unidentified coccoid greens

Cyanophyceae Oscillatoria rubescens Oscillatoria sp.

Euglenophyceae Euglena sp.

Rhodophyceae Batrachospermum sp.

## April 3, 1976

Bacillariophyceae Melosira granulata Melosira sp. Navicula spp. Stauroneis spp. Eunotia spp. Acnanthes spp. Cocconeis spp. Synedra spp. Frustulia spp. Diatoma spp. Meridion spp. Gomphonema spp.

Chlorophyceae Cladophora glomerata Rhizoclonium sp. Cosmarium spp. Closterium sp. Gloecapsa sp. Ulothrix sp. Cedogonium sp. Chaetophora sp. Pediastrum duplex P. simplex Scenedesmus bijuga S. dimorphus Calothrix sp. Stigeoclonium sp.

Cyanophyceae Nostoc sp. Oscillatoria rubescens Spirulina sp.

## Pyrrhophyceae Peridinium sp.

Chrysophyceae Dinobryon divergens June 27, 1976

Bacillariophyceae Navicula spp. Synedra spp. Cymbella spp. Cocconeis spp. Diatoma spp. Nitzschia spp. Surirella spp. Cyclotella spp. Frustulia spp. Meridion spp. Gomphonema spp.

Chlorophyceae Ankistrodesmus sp. A. convulutus A. longus Cladophora glomerata Rhizoclonium sp. Ulothrix sp. Oedogonium sp. Stigeoclonium sp. Cosmarium sp. Closterium sp. Spirogyra sp. Hydrodictvon sp. Gloecystis ampla Scenedesmus sp. S. abundans S. dimorphus S. quadricauda Pediastrum duplex P. simplex P. tetras Actinastrum sp. Sphaerocystis sp.

Cyanophyceae Oscillatoria spp. Spirulina sp. Arthrospira sp. Nostic sp.

いたいのないので、「「「「「「「」」」」

Pyrrhophyceae Peridinium sp.

## September 19, 1976

Bacillariophyceae Navicula spp. Synedra spp. Frustulia spp. Diatoma spp. Gomphonema spp. Meridion spp. Eunotia spp. Gyrosigma sp. Cymbella spp.

Chlorophyceae

- -

Closteriopsis sp. Scenedesmus bijuga S. abundans S. dimorphus Pediastrum duplex P. tetras Ulothrix sp. Oedogonium sp. Spirogyra sp. Hydrodictyon sp. Actinastrum sp. Cladophora glomerata Rhizoclonium sp. Stigeoclomium sp. Chaetophora sp.

Cyanophyceae Oscillatoria spp. Arthrospira sp.

Pyrrhophyceae Peridinium

Cryptophyceae Cryptomonas December 19, 1976

Bacillariophyceae Melosira granulata Melosira sp. Navicula spp. Synedra spp. Cymbella spp. Cocconeis spp. Achnanthes spp. Surirella spp. Diatoma spp. Nitzschia spp. Frustulia spp. Cyclotella spp.

Chlorophyceae Pediastrum duplex P. tetras Cosmarium spp. Closterium spp. Scenedesmus abundans Chlamydomonas sp. Staurastrum sp. Staurodesmus sp.

Cyanophyceae Oscillatoria rubescens Oscillatoria sp.

Rhodophyceae Batrachospermum sp. March 1, 1977

Bacillariophyceae Melosira glomerata Melosira spp. Navicula spp. Synedra spp. Stauroneis spp. Eunotia spp. Diatoma spp. Frustulia spp. Gomphonema spp. Gyrosigma sp. Acnanthes sp. Meridion spp. Cocconeis spp. Cymbella spp. Nitzschia spp.

Chlorophyceae Gloeocystis ampla Ankistrodesmus convultus Pediastrum duplex P. simplex P. tetras Cladophora glomerata Rhizoclonium sp. Mothrix sp. Calothrix sp. Oedogonium sp. Chaetophora sp. Stigeoclonium sp. Scenedesmus dimorphus S. abundans Cosmarium spp. Closterium sp.

Cyanophyceae Oscillatoria spp. Arthrospira sp. Nostoc sp.

Chrysophyceae Dinobryon sp.

#### May 1, 1977

Bacillariophyceae Melosira spp. Navicula spp. Synedra spp. Nitzschia spp. Surirella spp. Cocconeis spp. Cymbella spp. Diatoma spp. Gomphonema spp. Frustulia spp.

Chlorophyceae Cladophora glomerata Cosmarium spp. Rhizoclonium spp. Cedogonium sp. Ulothrix sp. Spirogyra sp. Hydrodictyon sp. Scenedesmus quadricauda Gloeocapsa sp. Pediastrum tetras P. duplex Chaetophora sp. Stigeoclonium sp. Calothrix sp.

Pyrrhophyceae Peridinium sp.

## INVERTEBRATE STUDIES (Benthos)

The purpose of this section is to compare the benthic populations of Sugar Creek before and after channel relocation. The pre-channel relocation study was conducted by McCraw on April 25, 1974. The postchannel relocation study was conducted between May 26 and June 12, 1978. A partial collection was made on July 20, 1976. Only a few quantitative facts were obtained due to the limited number of samples.

Qualitative and quantitative methods used were identical to McCraw (1974). All specimens were killed and preserved in 70% alcohol. All organisms, with the exception of some chironominae, were returned to the laboratory for identification and enumeration. Stations SC-1 and SC-3 were sampled during the pre- and post-channel relocation investigations. In addition, Station SC-1 was sampled July 20, 1976. Station 6 (refer to chemistry and periphyton investigation) was included in the post-channel relocation study.

The pool and riffle quantitative samples are reported separately to demonstrate the differences observed between the two types of stream bed habitats that were analyzed in this abbreviated investigations.

Staticm SC-1. Results of this station are contained in Appendix A. McCraw found this station to be the richest of the two stations sampled during the pre-channel relocation investigation with an average of 65 creanisms per square foot. In the post-channel relocation

study, 18 organisms per square foot were found in the riffle samples as compared to 34 organisms per square foot in the pool samples. The riffle samples were dominated by Ephemeroptera (68%) and Diptera (23%) as was the pool sample where Ephemeroptera comprised 61% of the total and Diptera 26%). McCraw found Emphemeroptera to comprise 51% of the total at this station without a subdominant.

Station SC-3. Results of this station are contained in Appendix B. McCraw found an average of 44 organisms per square foot at this station. In the post-channel relocation investigation, the riffle sampled yielded an average of 87 organisms per square foot with the pool sample reduced in numbers to an average of 25 organisms per square foot. In the riffle sample the benthic community was dominated by Diptera (54%) and contained subdominants in Ephemeroptera (28%) and Isopoda (13%). Isopoda (37%) and Diptera (36%) dominated the pool sample with Ephemeroptera (19%) present as a subdominant. This is contrasted to McCraw's study where 45% of the total were Ephemeroptera and Diptera contributed 28,5% of the total organisms.

Station 6. Results of this station are contained in Appendix C. This station was not included in the pre-channel relocation conducted by McCraw in 1974. This station is directly below the site of bridge construction on the main highway (U. S. 71). Only riffle samples were collected at this station. The pool area was too deep at this station for proper quantitative sampling. Ephemeroptera organisms contributed 61% of the total at this station with Trichoptera and Diptera contributing 13% and 9%, respectively.

18

Ephemeroptera was found to be dominant and the most diverse in the pre-channel relocation investigation. In the post-channel relocation study, Ephemeroptera occurred as co-dominants with Diptera and Isopoda. This shift in dominance is mot likely due to a time shift and consequently development and emergence of some organisms. Each of the 14 orders found in the initial study were found in the follow-up program with the exception of Hirudinea. The total organism count decreased at Station SC-1, where a large number of Epheme-'roptera were found in the initial investigation. This decrease in total numbers could be attributed to emergence of Ephemeroptera prior to the follow-up program. The total number of organisms at Station SC-3 remained about the same in both collections if the sums of the pool and riffle samples are lumped and averaged.

Although it is difficult to compare investigations separated by a span of four years, the community structure observed by McCraw in 1974 prevailed in the present collection.

The benthic fauna as with the periphyton communities appeared to be affected for only a short term, i.e. less than one week, during periods of high turbidity due to rains or the opening of the flood gates on Lake Bella Vista. The benthic community, although not officially sampled, was observed during each algal collection. This was not a rigorous kick net collection but rather general observations made by picking stones from the stream bottom. From these collections it was noted that the orders found during intensive collections were also present when only casual observations were made.

19

## APPENDIX A

Station SC-1-Qualatative June 12, 1978

Decapoda Astacidae

Isopoda Asellidae <u>Asellus sp.</u>

Ephemeroptera Baetidae <u>Baetis sp.</u> Heptageniidae <u>Stenonema sp.</u>

Oligochaeta

Diptera Chircnominae

Megaloptera Corydalidae <u>Corydalus cornutus</u>

Plecoptera Perlidae Perlesta sp.

Trichoptera Hydropsychidae <u>Cheumatopsyche sp.</u> Hydropsyche sp.

Gastropoda Ancylidae Ferrissia sp.

\*Tendipidae=Chironominae

Station SC-1-Qualatative July 20, 1976

Decapoda Astacidae

Isopoda Asellidae Asellus sp.

Epheneroptera Heptageniidae Stenonema sp.

Diptera Chironominae

Coleoptera Psephenidae <u>Psephenus sp.</u>

Tricladida Planariidae Dugesia sp.

Trichoptera Hydropsychidae <u>Hydropsyche sp.</u> Cheumatopsyche sp.

Gastropoda Ancylidae Ferrissia sp.

#### APPENDIX B

Station SC-3-Qualatative June 12, 1978

Decapoda Astacidae

Isopoda Asellidae <u>Assellus sp.</u>

Ephemeroptera Baetidae <u>Baetis sp.</u> Heptageniidae Stenonema sp.

Oligochaeta

Coleoptera Psephenidae <u>Psephenus sp.</u> Elmidae Stenelmis sp.

Megaloptera Corydalidae Corydalus cornutus

Trichoptera Rhyacophilidae Rhyacophila sp. Hydropsychidae Hydropsyche sp. Cheumatopsyche sp.

Diptera Chircnominae

Hemiptera Gerridae Trepobates sp.

\*Tendipidae=Chironominae

#### APPENDIX C

Station 6-Quantatative May 31, 1978 Decapoda 1 Astacidae Ephemeroptera Baetidae 37 Baetis sp. Heptageniidae 5 Stenonema sp. Isopoda Aselledae 1 Asellus sp. 3 Oligochaeta Tricladida Planariidae 4 Dugesia sp. Trichoptera Hydropsychidae Hydropsyche sp. 8 Rhyacophilidae 1 Rhyacophila sp.

Riffle

Diptera Chironominae Simuliidae	4 2
Coleoptera Elmidae Stenelmis sp.	3
Total organisms Mean	69 34.5

Riffle Station 6-Quantatativ May 26, 1978

Ephemeroptera Baetidae <u>Baetis sp.</u> Heptageniidae <u>Stenonema sp.</u>

Diptera Simullidae Chironominae

Trichoptera Hydropsychidae <u>Hydropsyche sp.</u> Cheumatopsyche sp.

Plecoptera Early Instar

Oligochaeta

Tricladida Planariidae Dugesia sp.

\*Tendipidae=Chironominae

(2 Samples)

## MAMMALIAN POPULATIONS

The purpose of this section is to describe population estimates of mammalian species and indicate what effect the channel relocation may have had on these populations. It was anticipated that the residing and transient mammals would be disrupted by direct destruction of habitat and peripheral effects of the construction operation.

The following assesses the actual effect of the project on the mammals at the construction site.

In order to maintain consistency, all procedures used in the original study were followed in the follow-up study. The three study plots used in the original study (Figure 1) were again used in this study. Plots 1 and 3 were essentially undisturbed by the construction; however, most of plot 2 was drastically altered.

Study plot 1 consists of oak, maple and sycamore overstory on an alluvial plain constituting the east bank of the creek. Area - 0.453 acres.

The northern portion (ca. 15-20%) of study plot 2 remained essentially the same--oak, hickory, walnut, maple, and sycamore overstory on a steep hillside (250-550 slope). The remainder of plot 2 southward consists of various grasses growing sparsely on the chert and shale rip-rap. This plot constitutes the west bank of the stream. Area - 0.347 acres.

Study plot 3 consists of abandoned agricultural land with secondary growth of sumac, red cedar and persimmon as well as various grasses. Area - 0.174 acres.

Sherman live traps and National live traps (medium) were used. Small National traps were not used in the follow-up study as they did not yield any results in the original study (White and Tyler, 1977). The Sherman traps were baited with peanut butter and the National traps with apple slices and sardines. The capture efficiency of the traps were checked and were relocated if necessary. All mammals captured were weighed, sexed, tagged, and released.

Population estimates were made using the Lincoln-Peterson markrecapture method, i.e. Population (P) =  $\frac{xn}{y}$ , where x equals the total captured each night, n equals the total previously marked and y equals the total recaptured each night. The population estimates were standardized to number per acre of equivalent habitat (White and Tyler, 1977). Squirrel populations were made using nest counts and again standardized as above.

All other data collected was qualitative. Plaster castings of footprints were made while some tracks were identified by direct observation when possible. In addition, visual sitings were noted. Also, identification by burrow and nest was made where possible.

Both the original study and the follow-up study were done in the late spring and early summer. The first study was done in 1975 and the follow-up was done in 1977.

D. Burrows, dens, and nests:		~			C. Plaster casting of footprints:				B. Observed during daylight hours:				•		A. Captured in Live Traps:	METHOD OF DOCUMENTATION	Inventory of at Little
 Scalopus aquaticus	Sylvalagus floridana	Procyon lotor	Canis latrans	Lynx rufus	Odocoileus virginianus	Sylvalagus floridana	Marmota monax	Sciurus niger	Sciurus carolinensis	Procyon lotor	Pitymys pinetorum	Sigmodon hispidus	Tamias striatus	Peromyscus leucopus	Peromyscus maniculatus	SPECIES	manmals documented during the Sugar Creek near Bella Vista j
Eastern Mole	Eastern Cottcntail	Raccoon	Coyote	Bobcat	White-tailed Deer	Eastern Cottontail	Woodchuck or Groundhog	Fox Squirrel	Eastern Gray Squirrel	Raccoon	Pine Vole	Hispid Cotton Rat	Eastern Chipmunk	White-footed Mouse	Deer Mouse	COMMON NAME	initial collections (1975) n Benton County, Ark.
ļ	22	N	N	N	N	1,2,3	N	N	N	1,2	Ļ	ယ	2	1,2	۳	STUDY PLOT REFERENCED	

27

.

## Initial Population Estimates (1975) Based On Trapping Results and the Relative Abundance of Species Present

STUDY PLOT	SPECIES CAPTURED	NUMBER CAPTURED	DIMENSION OF PLOT IN ACRES	MAMMAL NUMBER PER ACRE OF EQUIVALENT HABITAT
1	Peromyscus maniculatur	2	.453	4
1	Peromyscus leucopus	9	.453	11
1	Pitymys pinetorum	1	.453	2
2	Peromyscus leucopus	- 6 ·	. 347	12
2	Tamias striatus	7	.347	14
3	Sigmodon hispidus	7	.174	23
1,2	Procyon lotor	6	.800	8
2	Scirus niger*	16	.347	46

\* Determined by nest count.

D.			c.					в. (					A. (		
Burrows, dens, and nests:	~		Plaster casting & direct observation of footprints:					Observed during daylight hours:			je stalina se		Captured in live traps:	METHOD OF DOCUMENTATION	Inventory c in Ber
Castor canadensis	Sylvalagus floridana	Procyon lotor	Odocoileus virginianus	Didelphis marsupialis	Sylvalagus floridana	Marmota monax	Sciurus niger	Sciurus carolinensis	Procyon lotor	Signodon hispidus	Tamias striatus	Peromyscus leucopus	Peromyscus maniculatus	SPECIES	Inventory of mammals at Little Sugar Creek in Benton County, Arkansas (follow up
Beaver	Eastern Cottontail	Raccoon	White-tailed Deer	Opossum	Eastern Cottontail	Woodchuck or Groundhog	Fox Squirrel	Eastern Gray Squirrel	Raccoon	Hispid Cotton Rat	Eastern Chipmunk	White-footed Mouse	Deer Mouse	COMMON NAME	k near Bella Vista o study, 1977)
ىبر	1,3	ļ		ω	1,2,3	2		N	1,2	1,2,3	1,2	1,2	1,2	STUDY PLOT REFERENCED	

29

A STATE BOLL AND A STATE OF A

- <sup>-</sup>

Population estimates and relative abundance of mammal: Little Sugar Creek in Benton County, Arkansas (follow study, 1977).

STUDY PL <b>OT</b>	SPECIES	POPULATION ESTIMATE	NUMBER PER ACRE EQUIVALENT HABITAT
1	Peromyscus maniculatus	6	12
1	P. leucopus	5	10
2	P. leucopus	10	28
1	Signodon hispidus	4	. 8
2	S. hispidus	6	16
3	S. hispidus	4	23
1	Tamias striatus	3	6
2	<u>T. striatus</u>	5	12
1&2	Procyon lotor	3	4

It would be  $e_{\pi}/\mu^{\mu\nu}/\mu^{\mu\nu}$  is that construction such as that undertaken in this project might  $\mu^{\mu\nu}$  is location of resident and transient mammalian habitat and therefore  $\mu^{\mu\nu}$  as. This effect might particularly be expected species utilizing  $(1)^{\mu\nu}$   $\mu^{\mu\nu}$  construction actually occurred (study plot 2) in those areas where  $10^{\mu\nu}$  in peripheral areas. However, upon comparison and to a lesser  $e_{\pi}(\mu^{\mu})^{\mu}$  (White and Tyler, 1977) there appears to have with the original  $\mu^{\mu}(\mu^{\mu\nu})^{\mu\nu}$  on mammalian species in the area as a result of the highway  $p_{\pi}(\mu^{\mu\nu})$ 

The variation III is pulation estimates between the pre-construction and follow up investigation may simply be a manifestation of normal oscillations in paper ion size due to natality and mortality, immigration and emmigration and emmigratin and emmigration and emmigration and emmigration and emmigr the eastern chipmuch multiplication striatus breeds in April and again in late August and through mol of September and has a 31 day gestation period (Burt and Grossen<sup>(N)</sup>, 1976). Therefore the difference observed in the two studies may the two studies are the tw the first litter N is year (normally 2-8 individuals) may not have appeared above gives they usually don't until two-thirds grown. The deer mouse, Multimus maniculatus tends to congregate periodically and may not have "" mindomly dispersed throughout its range at that time, thereby effect trapping results. The population density of the raccoon, Provint for may vary from one per acre to one per 15 acres annually as the cting trapping results. Therefore, any quantitative information the raccoon from such a small area as that used

in this study must be scrutinized.

Viewed with these reservations, the data suggests that the construction project had probably little if any effect on the population size of the mammals found within the study area.

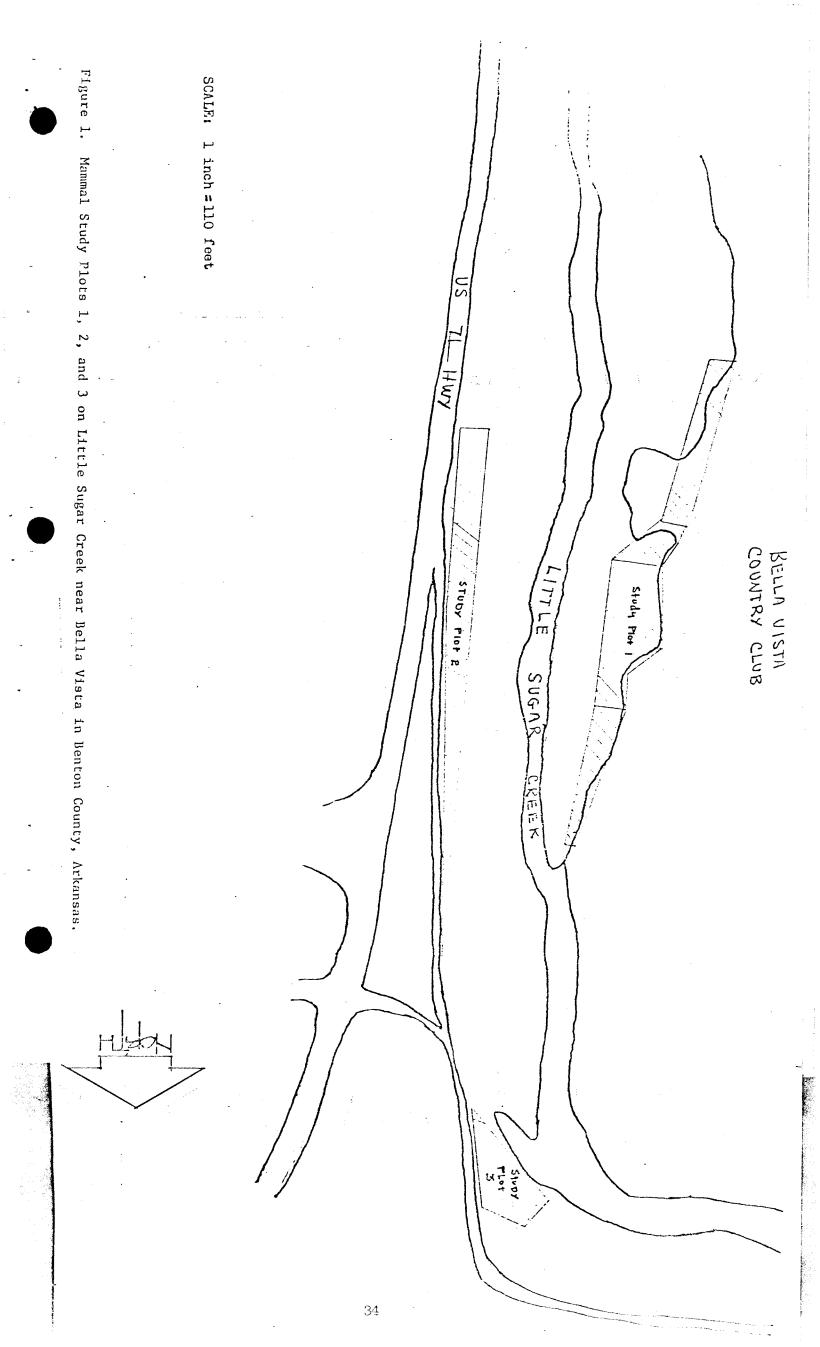
The qualitative data would also indicate that the construction project had little if any effect on the mammals in the area. With few exceptions, the mammalian species observed in the original study were again observed in the present study. Any discrepancies may simply be due to chance. For example, the fact that no pine voles, <u>Pitymys pinetorum</u> were observed or captured in the follow up study but were in the original study is not significant as only one was captured in the initial inventory.

The most noteworthy observation made in this study was the reutilization of study plot 2 which sustained the greatest alteration as a result of the highway construction. This area, once of the upland deciduous type is now covered with sparse vegetation - primarily grasses. However, all species reported to have inhabited this area prior to the construction again inhabit the area and in approximately the same numbers. The large rocks nearest the creek at the bottom of the steep hillside provide an excellent place for nests and burrows. All the species in this area are generalists with regard to habitat selection, nesting in forests and grasslands, rock burrows, tree stumps, etc. Therefore, this reutilization by these species is not surprising.

In addition, some species not previously reported in plot 2 were observed and captured in the present study i.e. <u>Tamias striatus</u> and Sigmodon hispidus. In fact, a rather large population of the latter

now inhabits study plot 2 (12 per acre of equivalent habitat).

Several observations made in the original study were not made in the follow-up study which are probably simply due to chance. There was no evidence of the presence of the coyote, <u>Canis latrans</u>, the eastern mole, <u>Scalopus aquaticus</u> and the pine vole, <u>Pitymys pinetorum</u>. However, the opossum, <u>Didelphis marsupialis</u> which was not observed in the original survey was sited in the follow-up inventory. Also the initial study, indicated den holes in the bank of the creek indicating the possible presence of the beaver, <u>Castor canadensis</u>. The evidence of habitat utilization and foraging by beavers was quite convincing and although not observed, a population of beavers in study plot 1 is highly probable.



## VASCULAR PLANTS AND VEGETATION TYPES

The vegetation at all three relocation sites near Bella Vista is typical of most floodplain areas of small streams and moist uplands found elsewhere in the Ozarks of Arkansas as described by Turner (1935), Arend and Julander (1948), Bullington (1962), Dale and Fullerton (1963), Youree (1969), Dale (1974), and many others. These sites have been extensively disturbed by man and are not considered to represent unique ecosystems. Also, no rare or endangered species of plants were noted in any of these areas.

Vegetation analysis was accomplished in June, 1975 through the use of transects for trees (Phillips, 1959) and by means of the ocular tube method for understories (Dale and Fullerton, 1963). The data were then compiled by methods described by Phillips (1959), dominant and important secondary species determined, and vegetation types designated by number.

A follow up study was done in June and July of 1977. The vegetation types noted in the initial study were present in 1977. The amount of total vegetation had been reduced, but with planting done by the Highway and Transportation Department at all sites, some recovery is expected.

Many opinions exist as to criteria for designation of dominants and important secondary species, but for the purpose of this study, dominants are considered to be plants that are the most numerous, conspicuous, or largest plants in each stratum (overstory, woody understory, and forest floor or open space areas) that exert community control. Important secondary species are those that may dominate locally within any vegetation type, or are the most conspicuous, numerous, or

largest plants except the dominants.

Plant species present in each relocation site were collected periodically during the investigation and pressed, dried, and identified. These are deposited in the University of Arkansas Herbarium, Fayetteville, as voucher specimens. Principal Vegetation Types (communities) of the Bella Vista Area. Overstory, woody understory and forest floor species of open areas that occur as dominants are indicated by number and important secondary species by letter in each vegetation type. Dash (---) indicates that no species occurred in the designated vegetation type as a dominant or important secondary species. Trees listed as woody understory are seedlings or small saplings.

Vegetation Types	Overstory	Woody Understory	Forest Floor or Open Areas
1.			<ol> <li>Meadow fescue</li> <li>Johnson grass</li> <li>Kentucky blue grass</li> <li>Orchard grass</li> <li>Bermuda grass</li> </ol>
2.	1. Bois d'arc 2. Sycamore		
3.	l. Box elder 2. Swamp dogwood	l. Poison ivy a. sumac	a. Johnson grass
4.	1. Swamp dogwood		a. Virginia wild rye
5.	· · · · · · · · · · · · · · · · · · ·		<ul> <li>a. Johnson grass</li> <li>b. Kentucky blue gras</li> <li>c. Chickweed</li> <li>d. Meadow fescue</li> <li>e. Buffalo clover</li> </ul>
6.	1. Sycamore 2. Green ash a. Box elder	1. American elm 2. Swamp dogwood 3. Red bud	1. Virginia wild rye a. Nodding fescue
7.	<ol> <li>Northern red oak</li> <li>Sycamore</li> <li>Chinquapin oak</li> <li>White oak</li> <li>Green ash</li> <li>Black walnut</li> </ol>	1. American elm 2. Swamp dogwood 3. Red bud	l. Johnson grass a. Water willow

## - continued

and works and the

Vegetation Types	Overstory	Woody Understory	Forest Floor or Open Areas
8.	<ol> <li>Sycamore</li> <li>Black willow</li> <li>American elm</li> <li>Green ash</li> <li>Ward's willow</li> </ol>		a. Johnson grass b. Meadow fescue c. Water willow
9. 			<ol> <li>Meadow fescue</li> <li>a. Johnson grass</li> <li>b. Kentucky blue grass</li> <li>c. Buffalo clover</li> <li>d. Sedge</li> </ol>
10.			1. Common plantain
11.	<ol> <li>White oak</li> <li>a. Green ash</li> <li>b. Box elder</li> <li>c. Black cherry</li> <li>d. Sycamore</li> <li>e. American elm</li> <li>f. Hackberry</li> <li>g. Mockernut hickory</li> </ol>		
12.	<ol> <li>Silver leaf maple</li> <li>Box elder         <ul> <li>Black cherry</li> <li>Mockernut hickory</li> </ul> </li> </ol>	2. American elm a. Hackberry	1. Virginia wild rye a. Yellow ironweed
13.	1. Sycamore 2. American elm a. Black walnut	<ol> <li>Box elder</li> <li>a. Pawpaw</li> <li>b. Persimmon</li> <li>c. Ohio buckeye</li> <li>d. Green ash</li> </ol>	<ol> <li>Virginia wild rye</li> <li>a. Stinging nettle</li> <li>b. Bear-foot</li> </ol>
14.	1. American elm 2. Hackberry a. Green ash b. Hackberry	1. American elm 2. Hackberry a. Green ash b. Hackberry	1. Virginia wild rye

I

I

I

I

I

I

I

1

.

5 **.** .

Ī

1

1.

I

I

### VASCULAR PLANTS

AT

RELOCATION SITE 1

ACANTHACEAE A	canthus Family	
Justicia amer	icana (L.) Vahl	Wate
Ruellia pedun	culata Torr.	Wild
ACERACEAE M	aple Family	
Acer negundo	L	Box
Acer sacchari	num L.	Silv
AMARANTHACEAE A	naranth Family	
Amaranthus sp	•	Amar
BALSAMINACEAE TO	ouch-me-not Family	
Impatiens cape	ensis Meerb.	Spot
BIGNONIACEAE T	rumpet Creeper Family	
Campsis radica	ans (L.) Seem.	Trun
CAMPANULACEAE Be	ellflower Family	
Triodanis per	foliata (L.) Nieuwl.	Venu
CAPRIFOLIACEAE Ho	oneysuckle Family	
Sambucus canac	lensis L.	Com
Symphoricarpos	orbiculatus Moench	Cora
Viburnum pruni	folium L.	Blac
CARYOPHYLLACEAE Pi	nk Family	
Dianthus armer	ia L.	Dept
<u>Stellaria</u> sp.		Chic
COMPOSITAE Su	nflower Family	
Achillea mille	efolium L.	Comm
Ambrosia artem	<u>usiifolia</u> L.	Comm
<u>Ambrosia</u> trifi	da L.	Hors

-----

Water Willow Wild Petunia

SITE 1

Box Elder Silver Maple

Amaranth

Spotted Touch-me-not

Trumpet Creeper

Venus' Looking Glass

ommon Elderberry oral Berry

Black Haw

Deptford Pink Chickweed

Common Milfoil Common Ragweed Horse Weed

	Aston
Aster sagittifolius Wedemeyer	Aster
<u>Aster</u> sp.	Aster
Astranthium integrifolium (Michx.) Nutt	Western Daisy
Chrysanthemum leucanthemum L.	Ox-eye Daisy
Erigeron philadelphicus L.	Philadelphia Fleabane
Lactuca serriola L.	Prickly Lettuce
Lactuca sp.	Wild Lettuce
Polymnia uvedalia L.	Bears-foot
Redbeckia laciniata L.	Wild Goldenglow
Silphium perfoliatum L.	Cup-plant
Silphium terebinthinaceum Jacq.	Prairie Dock
Solidago sp.	Goldenrod
Taraxacum officinale Wiggers	Common Dandelion
Verbesina alternifolia (L.) Britt.	Yellow Ironweed
Vernonia sp.	Ironweed
CONVOLVULACEAE Morning Glory Family	
Convolvulus sepium L.	Hedge Bindweed
CORNACEAE Dogwood Family	
Cornus drummondi Meyer	Rough-leaved Dogwood
CRUCIFERAE Mustard Family	
Barbarea vulgaris R. Br.	Yellow Rocket
Lepidium virginicum L.	Pepper Grass
Nasturtium officinale R. Br.	Water Cress
CUPRESSACEAE Cypress Family	
Juniperus virginiana L.	Red Cedar

.

Sur Courses of the States

A 1342

Charles Valor

Sedge Family CYPERACEAE Carex leavenworthii Dew. Cyperus sp. DIOSCOREACEAE Yam Family Dioscorea villosa L. FAGACEAE Beech Family Quercus muchlenbergii Engelm. Quercus rubra L. Geranium Family GERANIACEAE Geranium maculatum L. Geranium pusillum L. GRAMINEAE Grass Family Bromus racemosus L. Cynodon dactylon (L.) Pers. Dactylis glomerata L. Elymus virginicus L. Festuca elatior L. Festuca obtusa Biehler Panicum boscii Poir. Panicum sp. Poa pratensis L. Sorghum halepense (L.) Pers. Sphenopholis obtusata (Michx.) Scribn. JUGLANDACEAE Walnut Family Carya tomentosa Nutt. Mint Family LABIATAE

Prunella vulgaris L.

Sedge

Sedge

Wild Yam

Chinquapin Oak Northern Red Oak

Wild Geranium Cranesbill

Hairy Chess Bermuda Grass Orchard Grass Wild Rye Meadow Fescue Nodding Fescue Panic-grass Panic-grass Kentucky Blue Grass

Wedge Grass

Mockernut Hickory

Selfheal

LEGUMINOSAE Pea Family

Cercis canadensis L.

Desmodium sp.

Gleditsia triacanthos Marsh.

Melilotus sp.

Trifolium hybridum L. var. pratense Rabenh.

Trifolium reflexum L.

Vicia sativa L.

LILIACEAE Lily Family

Allium canadense L.

Smilax bona-nox L.

Smilax rotundifolia L.

MORACEAE

ALT & Brand Barren

Maclura pomifera (Raf.) Schneid.

Mulberry Family

Morus rubra L.

NYCTAGINACEAE Four-o'clock Family

Mirabilisnyctaginea(Michx.) Mac M.OLEACEAEOlive FamilyFraxinuspennsylvanica Marsh.ONAGRACEAEEvening Primrose Family

Oenothera serrulata Nutt.

PASSIFLORACEAE Passion-flower Family

Passiflora lutea L.

PHYTOLACCACEAE Pokeweed Family

Phytolacca americana L.

POLEMONIACEAE Phlox Family

Phlox divaricata L. var. laphamii Wood Redbud Tick Trefoil Honey Locust Sweet Clover Alsike Clover Buffalo Clover Common Vetch

Wild Garlic

Bullbrier

Greenbrier

Osage Orange

Red Mulberry

Wild Four-o'clock

Green Ash

Evening Primrose

Passion-flower

Pokeweed

Blue Phlox

PLANTAGINACEAE Plantain Family Plantago lanceolata L. Plantago major L. PLATANACEAE Plane Tree Family Platanus occidentalis L. Buckwheat Family POLYGONACEAE Polygonum sp. Rumex altissimus Wood Primrose Family PRIMULACEAE Lysimachia nummularia L. ROSACEAE Rose Family Geum sp. Potentilla sp. Prunus serotina Ehrh. Prunus sp. Rubus sp. Willow Family SALICACEAE Populus deltoides Marsh. Salix caroliniana Michx. Salix nigra Marsh. SCROPHULARIACEAE Figwort Family Penstemon digitalis Nutt. Verbascum blattaria L. RUBIACEAE Madder Family Cephalanthus occidentalis L. Galium triflorum Michx.

and the second second

English Plantain Common Plantain

Sycamore

Smartweed

Pale Dock

Moneywort

Avens Five Finger Black Cherry Cherry Blackberry

Cottonwood Ward's Willow Black Willow

Beard-tougue Moth Mullein

Buttonbush Sweet-scented Bedstraw

Sherardin arvensis L. Elm Family ULMACEAE Celtis laevigata Willd. Ulmus americana L. Daucus carota L. Sanicula canadensis L. Thaspium barbinode (Michx.) Nutt. Thaspium trifoliatum (L.) Gray Nettle Family URTICACEAE Boehmeria cylindrica (L.) Sw. Valerian Family VALERIANACEAE Valerianella radiata (L.) Dufr. VERBENACEAE Vervain Family Lippia lanceolata Michx. Violet Family

Sugarberry American Elm Queen Anne's Lace Black Snakeroot Meadow Parsnip Meadow Parsnip

Field Madder

False Nettle

Corn Salad

Fog Fruit

VIOLACEAE

Viola sp.

Real Merchin and to save the sta

Violet

Grape Family VITACEAE

Parthenocissus quinquefolia (L.) Planch.Virginia Creeper

Vitis vulpina L.

Winter Grape

## VASCULAR PLANTS

AT

## RELOCATION SITE 2

### SITE 2

ALISMACEAE Water Plantain Family Sagittaria sp. Custard Apple Family ANNONACEAE Asimina triloba (L.) Dunal BETULACEAE Birch Family Ostrya virginiana (Mill.) K. Koch BIGNONIACEAE Trumpet Creeper Family Campsis radicans (L.) Seem. CAPRIFOLIACEAE Honeysuckle Family Lonicera flava Sims Viburnum prunifolium L. Viburnum rufidulum Raf. CARYOPHYLLACEAE Pink Family Saponaria officinalis L. CISTACEAE Rockrose Family Lechea tenuifolia Michx. COMMELINACEAE Spiderwort Family Commelina communis L. COMPOSITAE Antennaria plantaginifolia (L.) Hook. Aster patens Ait. Aster sagittifolius Wedemeyer Chichorium intybus L. Eupatorium serotinum Michx. Heliopsis helianthoides (L.) Sweet

19 A. A.

### Arrowhead

Pawpaw

Ironwood

Trumpet Creeper

Yellow Honeysuckle Black Haw Southern Black Haw

Bouncing Bet

Pinweed

Day-flower

Pussy's Toes Spreading Aster Aster Common Chicory Late Boneset

Ox-eye

Solidago sp.

Sonchus asper (L.) Hill

Xanthium strumarium L.

CONVOLVULACEAE Morning Glory Family

Convolvulus sepium L.

CRUCIFERAE Mustard Family

Lepidium virginicum L.

Nasturtium officinale R. Br.

Rorippa islandica (Oeder) Borbas

CYPERACEAE Sedge Family

Carex tribuloides Wahlenb.

Scirpus atrovirens Willd.

DIOSCOREACEAE Yam Family

Dioscorea villosa L.

EBENACEAE Ebony Family

Diospryros virginiana L. ERICACEAE Heath Family

Vaccinium stamineum L.

FAGACEAE

Quercus alba L.

<u>Quercus</u> <u>muehlenbergii</u> Engelm.

Beech Family

GRAMINEAE Grass Family

<u>Danthonia spicata</u> (L.) Beauv. <u>Festuca elatior</u> L. <u>Panicum boscii</u> Poir. <u>Panicum</u> sp.

Sorghum halepense (L.) Pers.

Goldenrod

Spiny-leaved Sow Thistle

Cocklebur

Hedge Bindweed

Pepper Grass

Water Cress

Marsh Yellow Cress

Sedge

Common Bulrush

Wild Yam

Persimmon

Deerberry

White Oak

Chinquapin Cak

Poverty Oat Grass Meadow Fescue Panic-grass Panic-grass Johnson Grass

HYPERICACEAE St. John's-wort Family Hypericum sp. IRIDACEAE Iris Family Sisyrinchium bermudiana L. JUNCACEAE Rush Family Juncus effusus L. JUGLANDACEAE Walnut Family Carya cordiformis (Wang.) K. Koch Juglans nigra L. LABIATAE Mint Family Prunella vulgaris L. Teucrium canadense L. LAURACEAE Laurel Family Lindera benzoin (L.) Blume Sassafras albidum (Nutt.) Nees LEGUMINOSAE Pea Family Cercis canadensis L. Desmodium sp. Gleditsia triacanthos L. Melilotus albus Desr. Trifolium pratense L. LILIACEAE Lily Family

Polygonatum canaliculatum (Muhl.) Pursh Solomon's Seal MORACEAE Mulberry Family Maclura pomifera (Raf.) Schneid. Osage Orange Morus rubra L. Red Mulberry

Bue-eyed Grass

St. John's-wort

Soft Rush

Bitternut Hickory

Black Walnut

Selfheal

Woodsage

Spice Bush

Sassafras

Redbud Tick Trefoil Honey Locust White Sweet Clover Red Clover

Four-o'clock Family NYCTAGINACEAE Mirabilis nyctaginea (Michx.) Mac M. Evening Primrose Family CNAGRACEAE Oenothera speciosa Nutt. Poppy Family PAPAVERACEAE Papaver dubium L. Plantain Family PLANTAGINACEAE Plantago major L. Buckwheat Family POLYGONACEAE Polygonum scandens L. Polygonum sp. Rose Family ROSACEAE Amelanchier arborea (Michx. f.) Fern. Physocarpus opulifolius (L.) Maxim. Prunus serotina Ehrh. Rosa setigera Michx. Rubus sp. Rue Family RUTACEAE Ptelea trifoliata L.

SCROPHULARIACEAE Figwort Family

1

Gerardia grandiflora Benth. Penstemon tubaeflorus Nutt.

SOLANACEAE Potato Family

<u>Physalis</u> sp. STAPHYLEACEAE Bladder-nut Family Staphylea trifolia L. Wild Four-o'clock

White Evening Primrose

Blind Eyes

Common Plantain

False Buckwheat Smartweed

Shadbush Ninebark Black Cherry Pasture Rose Blackberry

Hop Tree

Gerardia

Beard-tongue

Ground Cherry

American Bladder-nut

## <u>Arkansas</u> <u>Game & Fish</u> Commission

STEVE N. WILSON, Director

#### NO. 2 NATURAL RESOURCES DR. LITTLE ROCK, ARKANSAS 72205

Security Guard

Mr. Jim Gaither, Assistant Division Head of the Environmental Division, Arkansas Highway and Transportation Department, will stop by this building on Friday, June 26, 1981, between 6:30 a.m. and 7:00 a.m.

Please be watching for him during this period of time, in order that you can give him this stack of slides and information.

Thank you.

D. Baker Director's Office

TILIACEAE Linden Family

The second s

Tilia americana L.

Basswood

ULMACEAE Elm Family

Ulmus alata Michx.

<u>Ulmus</u> americana L.

UMBELLIFERAE Parsley Family

Sanicula canadensis L.

Torilis japonica (Houtt.) DC.

Winged Elm American Elm

Black Snakeroot Hedge Parsley

VITACEAE Grape Family

Parthenocissus quinquefolia (L.) Planch.Virginia Creeper Vitis vulpina L.

### VASCULAR PLANTS

AT

## RELOCATION SITE 3

ANNONACEAE Custard Apple Family Asimina triloba (L.) Dunal ARISTOLOCHIACEAE Birthwort Family Asarum canadense L. BALSAMINACEAE Tough-me-not Family Impatiens pallida Nutt. BETULACEAE Birch Family Corylus americana Walt. CAMPANULACEAE Bellflower Family Triodanis biflora (R.&P.) Greene CAPRIFOLIACEAE Honeysuckle Family Lonicera japonica Thunb. Viburnum prunifolium L. Viburnum rufidulum Raf. COMMELINACEAE Spiderwort Family Commelina erecta L. COMPOSITAE Sunflower Family Astranthium integrifolium (Michx.) Nutt.Western Daisy Beggar Ticks Bidens sp. Chrysanthemum leucanthemum L. Ox-eye Daisy Cichorium intybus L. Common Chicory Heliopsis helianthoides (L.) Sweet Ox-eve Solidago sp. Goldenrod Verbesina alternifolia (L.) Britt. Yellow Ironweed CORNACEAE Dogwood Family Cornus obliqua Raf. Swamp Dogwood Nyssa sylvatica Marsh Black Gum

Pawpaw

Wild Ginger

Pale Touch-me-not

Hazelnut

Venus' Looking Glass

Japanese Honeysuckle Black Haw Southern Black Haw

Day-flower

Arabis laevigata (Muhl.) Poir. Barbarea vulgaris R. Br. Lepidium virginicum L. Thlaspi perfoliatum L. Sedge Family CYPERACEAE Carex gracilescens Steud. Carex leavenworthii Dew. Ebony Family EBENACEAE Diospyros virginiana L. Horsetail Family EQUISETACEAE Equisetum hyemale L. EUPHORBIACEAE Spurge Family Acalypha rhomboidea Raf. Geranium Family GERANIACEAE Geranium carolinianum L.

GRAMINEAE

CRUCIFERAE

Grass Family

Mustard Family

Bromus japonicus Thunb.

Bromus racemosus L.

Bromus tectorum L.

Dactylis glomerata L.

Elymus virginicus L.

Festuca elatior L.

Festuca myuros L.

Festuca obtusa Biehler

Hordeum pusillum Nutt.

Lolium multiflorum Lam.

Smooth Rock Cress Yellow Rocket Pepper Grass Perfoliate Penny Cress

Sedge Sedge

Persimmon

Winter Scouring Rush

Three-seeded Mercury

Cranesbill

Hairy Chess Downy Chess Orchard Grass

Japanese Chess

or children of these

Wild Rye

Meadow Fescue

Fescue

Nodding Fescue

Little Barley

Italian Rye Grass

Poa pratensis \_\_\_\_

Poa sylvestrie 1. Gray

HIPPOGASTANACEAE Horse Chestnut Family

Aesculus glab Willd.

LABIATAE Mar Family

Lamium purpuren L.

Perilla frutesens (L.) Britt. Teucrium canazzse L.

· LAURACEAE Larel Family

Lindera benze (L.) Blume

LEGUMINOSAE P= Family

Amorpha frutizza L.

Gleditsia trizathos L.

Trifolium hybrin L. var. przzse Rabenki.

Trifolium promiens L.

<u>Vicia sativa</u> -

LILIACEAE L= Family

Allium canade L.

MENISPERMACEAE Massed Family

Cocculus carcins (L.)

NYCTAGINACEAE FII-D'clock Family

Mirabilis nycznea (Micza.) Mac. M.

OXALIDACEAE War Sorrel Family

Oxalis diller acq.

PASSIFLORACEAE Pan-flower Family

Passiflora luzz.

Kentucky Blue Grass

Sylvan Blue Grass

Chio Buckeye

Dead Nettle Beef-steak Plant Wood Sage

Spice Bush

False Indigo

Honey Locust

Alsike Clover

Large Hop Clover Common Vetch

Wild Garlic

Carolina Moonseed

Wild Four-o'clock

Yellow Wood Sorrel

Passion-flower

POLYGONACEAE Buckwheat Family

Polygonum persicaria L.

Polygonum scandens L.

Polygonum sp.

Rumex altissimus Wood

Rumex crispus L.

RANUNCULACEAE Buttercup Family Cimicifuga racemosa (L.) Nutt.

Ranunculus septentrionalis Poir.

ROSACEAE Rose Family

Amelanchier arborea (Michx. f.) Fern.

Geum canadense Jacq.

Prunus americana Marsh.

Rubus occidentalis L.

RUBIACEAE Madder Family

Galium aparine L.

Galium obtusum Bigel. Galium triflorum Michx.

SALICACEAE Willow Family

Salix caroliniana Michx.

SAPOTACEAE Sapodilla Family

Bumelia lanuginosa (Michx.) Pers.

SCROPHULARIACEAE Figwort Family

Veronica arvensis L.

SOLANACEAE Potato Family

Physalis pubescens L.

Physalis sp.

Lady's Thumb False Buckwheat Smartweed

Pale Dock

Sour Dock

Black Cohosh Swamp Buttercup

Shadbush White Avens Wild Plum

Black Raspberry

Cleavers

Bedstraw Sweet-scented Bedstraw

Ward's Willow

Chittem-wood

Corn Speedwell

Ground Cherry

Ground Cherry

Elm Family ULMACEAE <u>Celtis</u> <u>occidentalis</u> L. Ulmus americana L. Parsley Family UMBELLIFERAE Osmorhiza longistylis (Torr.) DC. Torilis japonica (Houtt.) DC. Nettle Family URTICACEAE Boehmeria cylindrata (L.) Sw. Laportea canadensis (L.) Guad. Valerian Family VALERIANACEAE Valerianella radiata (L.) Dufr. Grape Family VITACEAE Vitis cinerea Engelm. <u>Vitis</u> <u>vulpina</u> L.

Chart - Viller Handle Statistics and Barrow

Ī

Ī

I

À

1

1

Ì

Ì

1

Í

Hackberry

American Elm

Anise Root Hedge Parsley

False Nettle

Corn Salad

Grayback Grape Winter Grape

# FISH POPULATION CONFIGURATION

The purpose of this part of the study was to determine the reestablishment of a fish community after the channel relocation had taken place. Fish were collected on four occasions prior to construction, once in April, May, June, and July of 1975. The follow-up collections occured in March, April, June, and August of 1978. Sampling was done using a 20 foot seine and a backpack electroshocker.

The original creek channel was not disturbed during the construction of the new channel due to a bridge that was constructed to move equipment across the creek (see <u>Conclusions and Discussion</u>). After the new stream channel was constructed, water was allowed to backwash into the new channel. During this "ageing in" process, fish had access to the new channel as well as the original creek channel. On many occasions large numbers of fish were observed swimming in the quiet water of the new channel prior to the diversion of the stream.

A storm, which caused the creek to overflow its banks, washed out the earth dam that was preventing rapid water flow through the new channel on January 12, 1976, approximately seven months after the construction of this new channel. After this occurred the creek flowed through both the old and the new channels until June, 1976 when the old channel was filled for road construction.

Contraction of the local division of the loc

By the time the old channel was filled in, the new channel had become established as an integral part of the creek and was being used by the fish in the area. This probably accounts for the near complete repopulation, in terms of configuration, demonstrated by the species list. Had fish been collected on a bi-weekly basis for one year before

and after the channel relocation, it is likely that the data would reflect total repopulation because of the small difference observed as a result of the eight collections.

1

1

### Fishes Captured Before and After Channel Relocation

Cyprinidae

Campostoma anomalum

Dionda nubila

Nocomis asper

Notropis pilsbryi

Notropis rubellus

Phoxinus arythrogaster

Semotilus astromaeulatus

Catostomidae

Catostomus commersoni

white sucker

creek chub

stoneroller

Ozark minnow

redspot chub

duskystripe shiner

southern redbelly dace

rosyface shiner

Poeciliidae

Gambusia affinis

mosquitofish

Centrarehidae

Ambloplites rupestris		rock bass
Lepomis cyanellus	i	green sunfish
Lepomis macrochirus	1	bluegill
Micropterus salmoides		largemouth bass

Percidae

Etheostoma blennioides Etheostoma flabellare Etheostoma punctulatum greenside darter fantail darter stippled darter



I

Etheostoma spectabile

Etheostoma zonale

Percina caprodes

Percina copelandi

orangethroat darter

banded darter

logperch

channel darter

Cottidae

Cottus carolinae

banded sculpin

Fishes Collected Before Channel Relocation, Not Collected After Channel Relocation

Cyprinidae

Notemigonus crysoleucas

golden shiner

Centrarchidae

Micropterus dolomieui

smallmouth bass

Fishes Collected After Channel Relocation Not Collected Before Channel Relocation

Catostomidae

Moxostoma duquesnei

black redhorse

Moxostoma erythrurum

golden redhorse

#### WATER CHEMISTRY

In order to assess the effects of the channel relocation project on water quality, several parameters were studied at eight different locations including above the channel changes. Samples were taken every two weeks beginning in August of 1974 and continuing through July of 1977. The parameters studied were alkalinity, nitrate nitrogen, dissolved oxygen, pH, phosphate, silica, specific conductance, suspended solids, turbidity, and temperature.

The procedures used for the analyses were as follows:

Nitrate nitrogen, orthophosphate, and silica were measured according to procedures described in:

Standard Methods for the Examination of Water and Wastewater. American Public Health Association, 12 ed, 1965, 769 p.

Nitrate nitrogen: Perkin-Elmer dual beam UV-Vis spec. S. M. P. 200.

Orthophosphate: B & L Spec. 70. read absorbance at 705 nm. S. M. p. 234. Stannous Chloride Method.

Silica: B & L Spec. 70. read absorbance at 815 nm. S. M. p. 264. Colorimetric Heteropoly Blue Method.

Temp and DO: Yellow Springs Instruments Meter YSI tl. Calibrate meter by using modified Winkler Method of  $O_2$  determination. Measurements taken in the field.

pH and Alkalinity: Corning pH meter. Reads pH directly. Titrate with sulfuric acid to pH 4.5 to determine alkalinity.

Turbidity: Hach 2100 A Turbidity instrument. Reads turbidity in NTU.

Suspended solids: Alternate method used of preweighing a glass fiber filter, drying it, and reweighing it. The difference in weight x 4(250 mls filtered) equals the milligrams of suspended solids/liter.

Conductivity: Direct reading conductivity meters were used throughout the study. Meters used were Hach DR-EL 2 with conductivity capability and a Yellow Springs YSI-33. (Hach instrument used until during first year only). Alkalinity, which refers to the capability of water to neutralize acids, was apparently not affected by the channel relocation or the construction activity. A sharp drop between the 20th and 23rd months (figure 2) is likely due to heavy rains which caused increased flow through the creek during this time.

Nitrate nitrogen, which represents the most completely oxidized state of nitrogen commonly found in water, showed no significant change between stations (figure 3) or any effect of the channel relocation or construction. Fluctuations, instead, seemed to be seasonal. Increased levels of nitrate would have indicated biological wastes in the final stages of stabilization or possibly runoff from fertilized slopes.

Dissolved oxygen (figure 4) showed stability between stations and also indicated no effect of channel relocation and construction. Stations 1 and 2, which were upstream from the construction, generally showed equivalent readings to the remaining six stations. As anticipated the D.O. followed the gas laws and showed an inverse relationship with temperature.

pH, which expresses waters tendency to accept or donate protons (hydrogen ions) on a scale of 0 (very acidic) to 14 (very basic), tended to show seasonal variation (figure 5) and was apparently not effected by the project. The creek tended to be only slightly basic and fairly stable with a typical range of 7.4 to 8.0.

Phosphates often occur in natural waters and can enter a stream from fertilizer runoff or biological wastes and residues. A certain amount of phosphate is essential for stream life and is often the limiting nutrient for growth. Too much can produce eutrophication or

over-fertilization if large amounts of nitrates are present. The result would be a large growth of aquatic vegetation and the eventual lowering of the dissolved oxygen content of the stream due to the death and decay of the aquatic vegetation. The only station which showed any non-conformity (lower readings) indicating that the lake was the determining factor. Lake Bella Vista is a small recreational reservoir, whose level is controlled by a spillway dam, located just east of Highway 71 at Bella Vista. The condition of this small reservoir varies throughout the year and large algal blooms are seen frequently.

Silica, which normally exists as an oxide (SiO<sub>2</sub>) or as a silicate  $(SiO_42-$  and  $SiO_32-)$ , will be present in greater than normal amounts during times of increased runoff and in streams near new construction. No significant variances were noted between stations and due to the abundant use of erosion control and careful construction (see <u>Conclusions and Discussion</u>) no increase in silica was observed during construction (Figure 7).

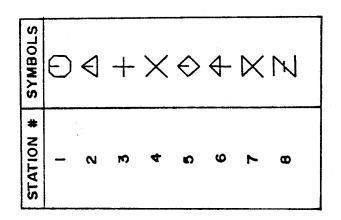
Specific conductance is a measurement of the water's capacity for conveying an electrical current. Changes in conductivity can signal fluctuations in a stream purity and indicate a need for additional analysis. The various stations exhibited little difference throughout the project indicating that the channel relocation had little effect on conductivity (Figure 8). The difference in the data from the first ten months and the remainder is a result of the use of different instruments. A Hach field kit containing a conductivity meter was used initially and a Yellow Springs YSI-33 was used for the remainder of the project.

Suspended solids in water are measured to get an empirical

estimate of water quality by measuring the amount of suspended material present. As expected, construction in and around did cause temporary increases in suspended materials (Figure 9). Station 1, above Lake Bella Vista showed consistently lower concentrations indicating that the road construction and the activity by the Bella Vista maintenance people were causing the higher concentrations noted at Stations 2-8. Data from these stations indicated that the channel relocation project had little effect on suspended solids. Only during construction of the new channel was any increase noted at all.

Turbidity indicates the amount of particulate matter present in water which affects the optical property of the water. Station 1 again was consistently lower in its values and the other stations remained fairly close. This also indicates that road construction and maintenance around Bella Vista were the contributing factors influencing the higher readings (Figure 10).

Temperature showed seasonal variances and almost no variation between stations (Figure 11). It has been reported that channelization projects where vegetation is cleared, the stream temperature will rise (Patrick, 1973). No evidence of a temperature rise corresponding to the channel relocation was noted. The careful attention given the existing vegetation during the new channel's construction seemed to have "paid off".



ſ

ſ

.

I

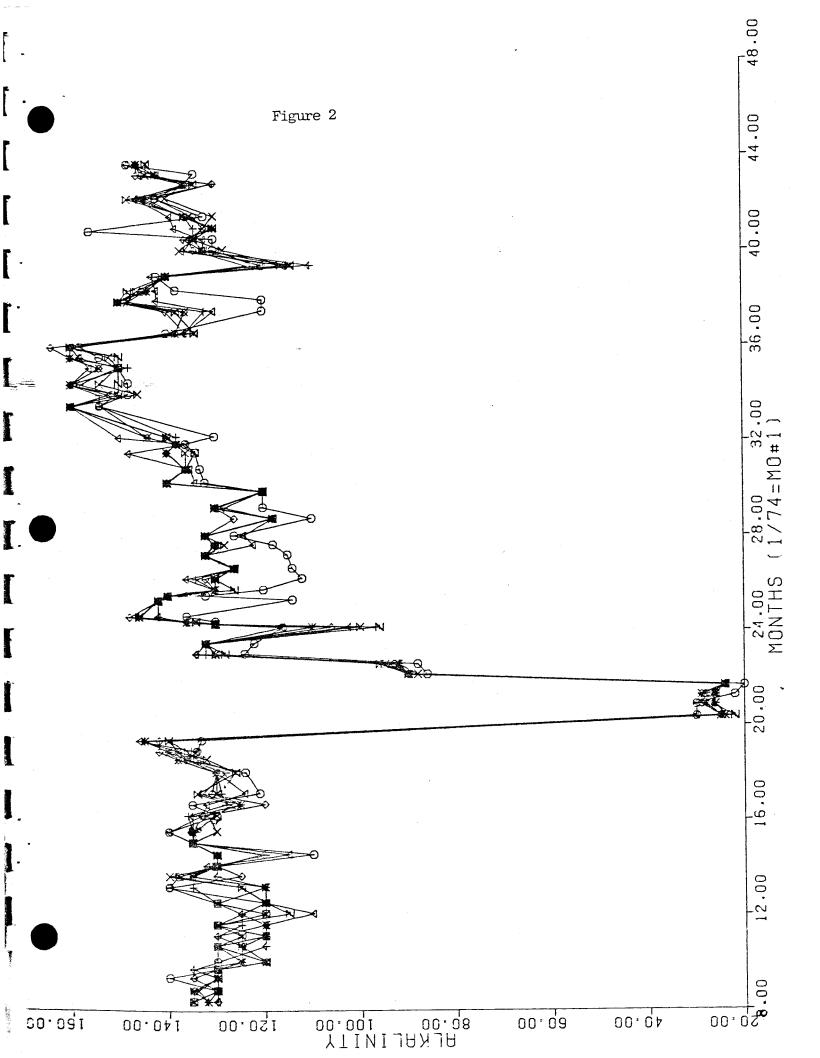
Sec.

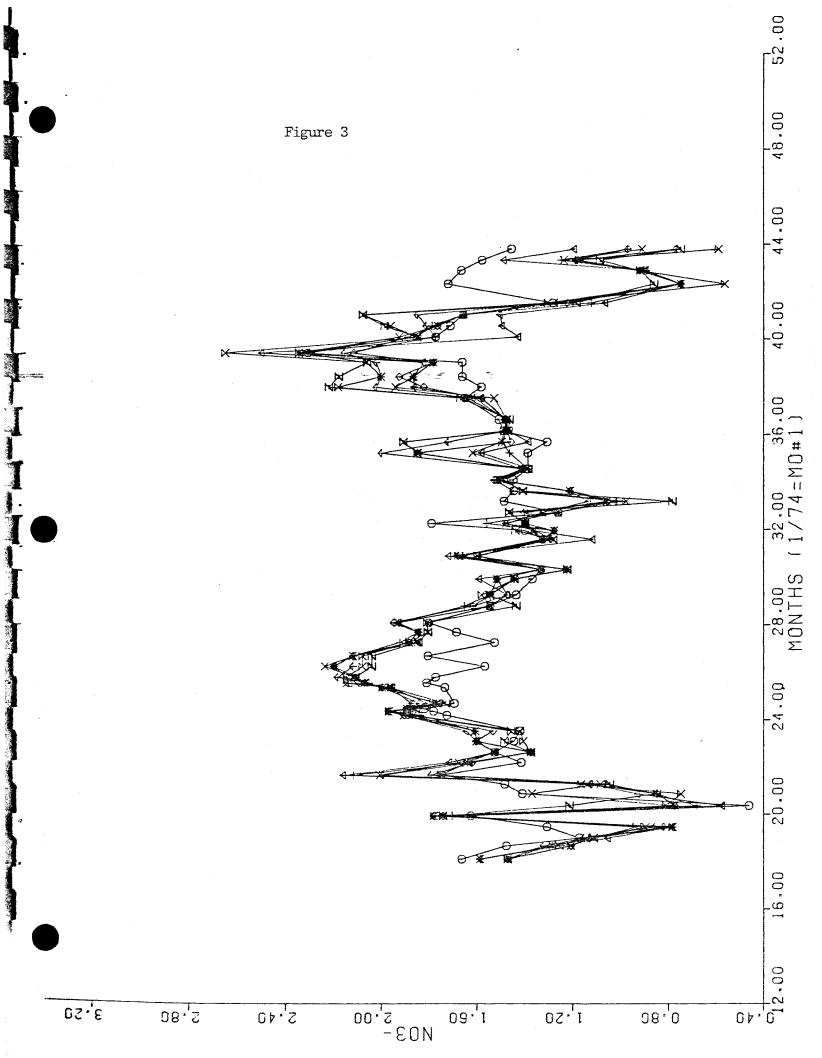
]

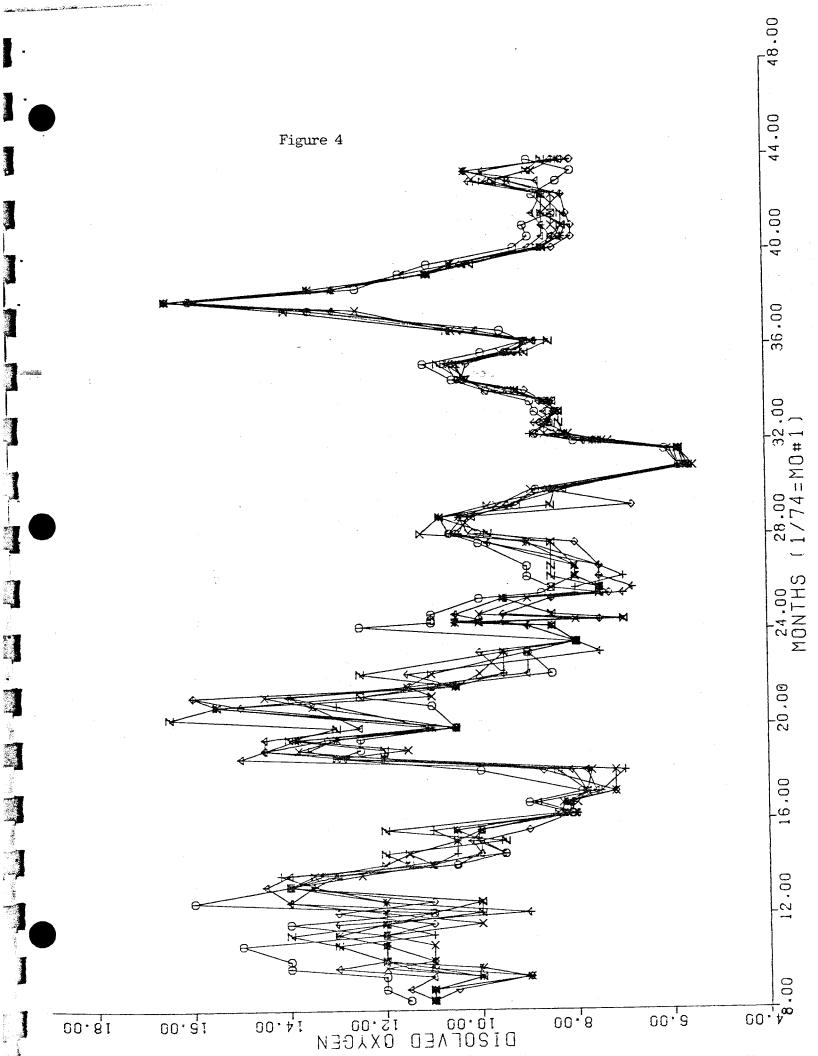
J.

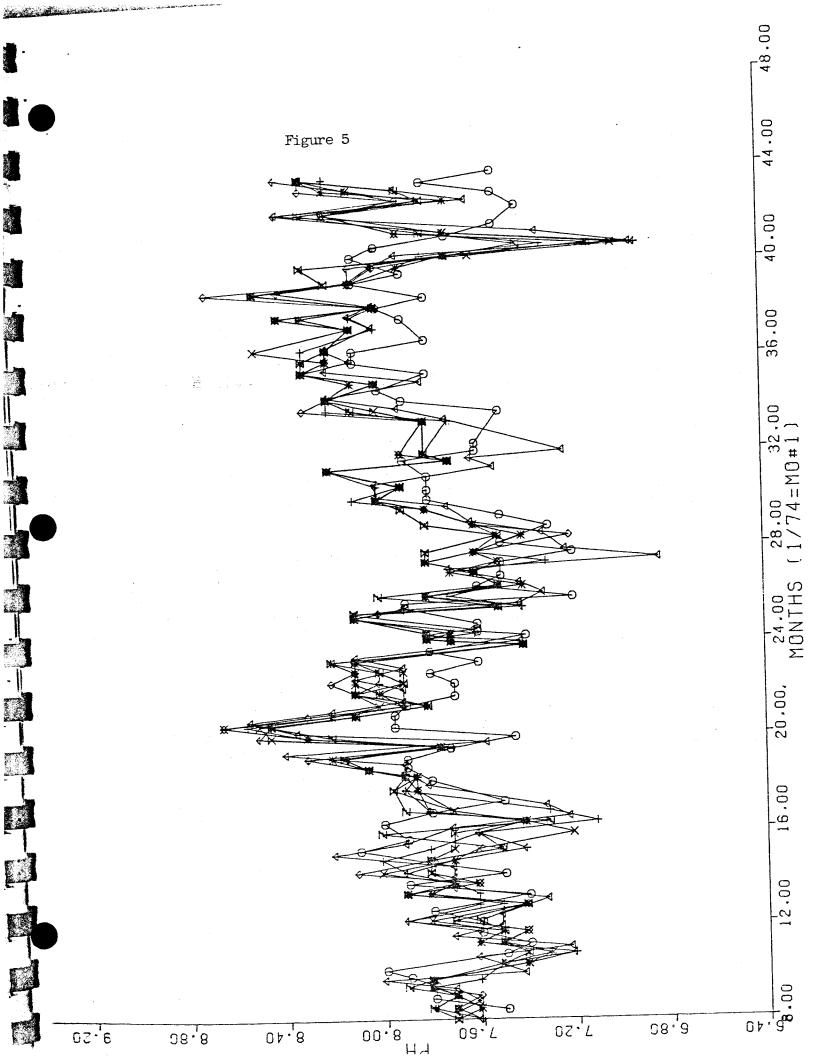
J.

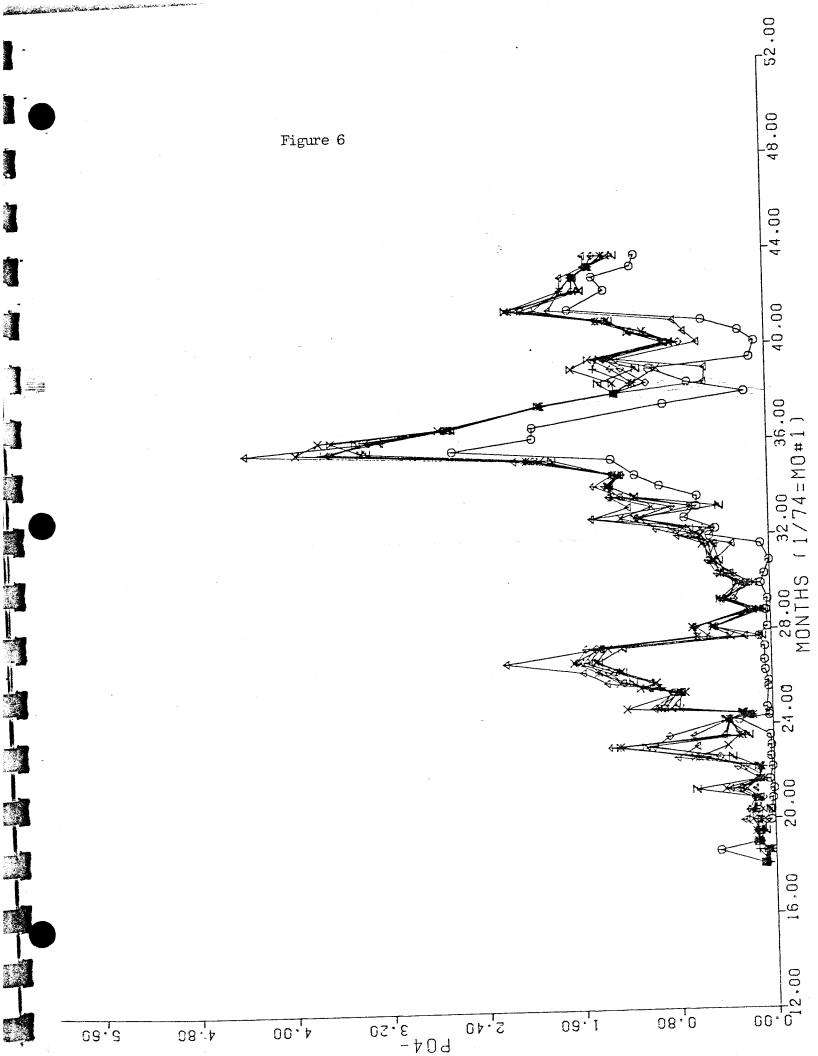
LEGEND FOR FIGURES

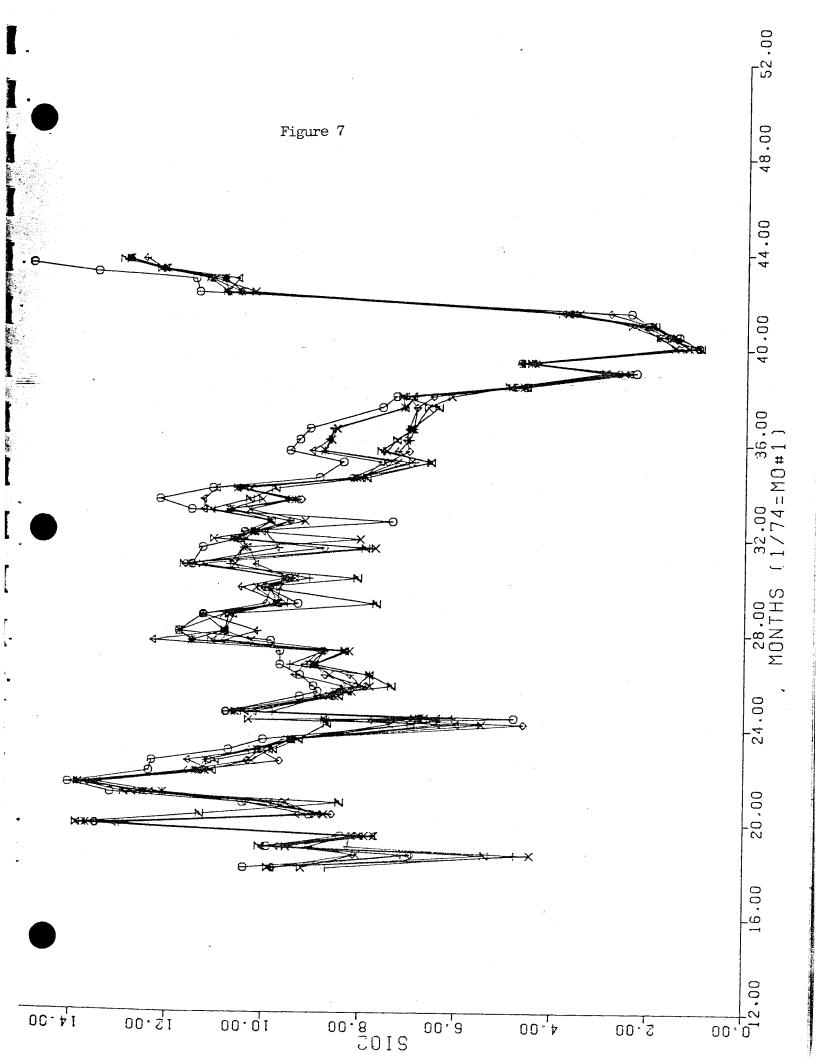


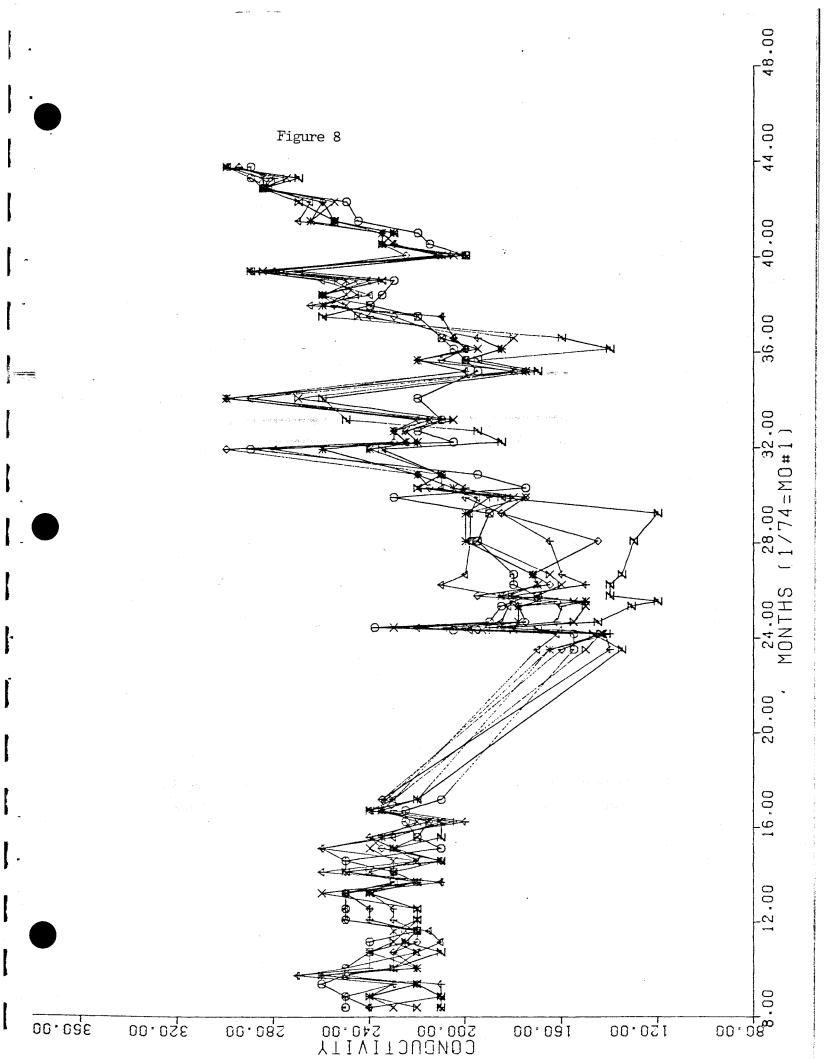


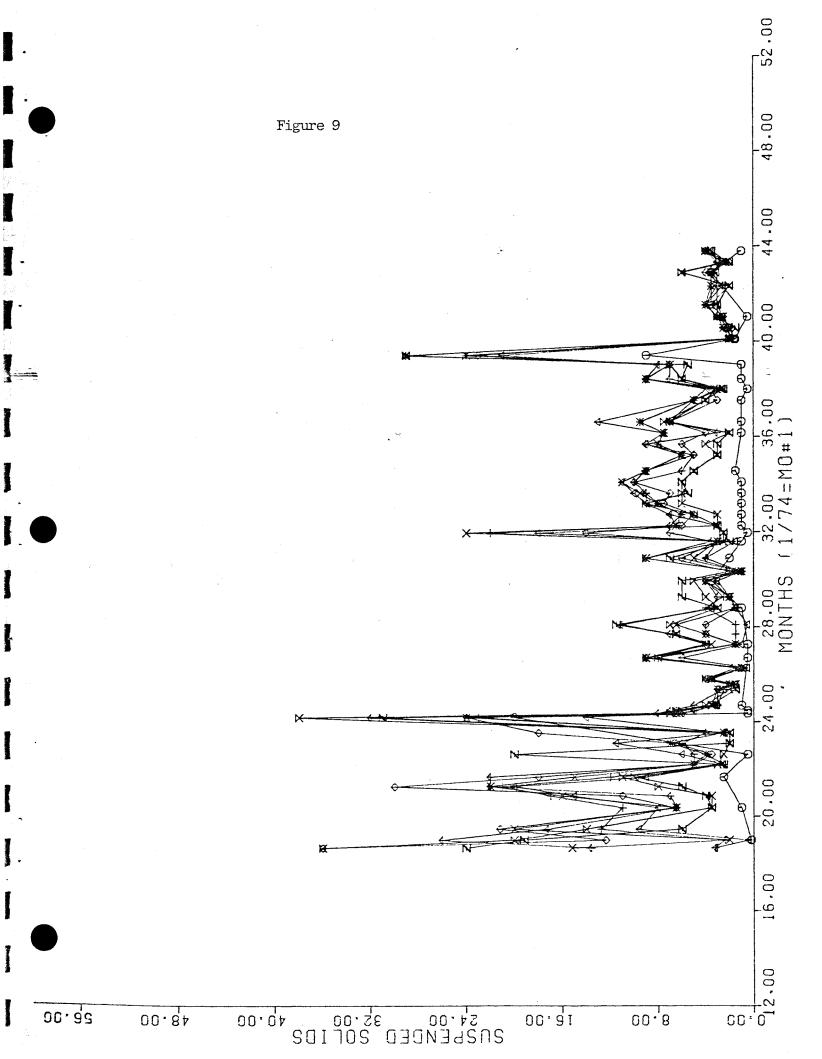


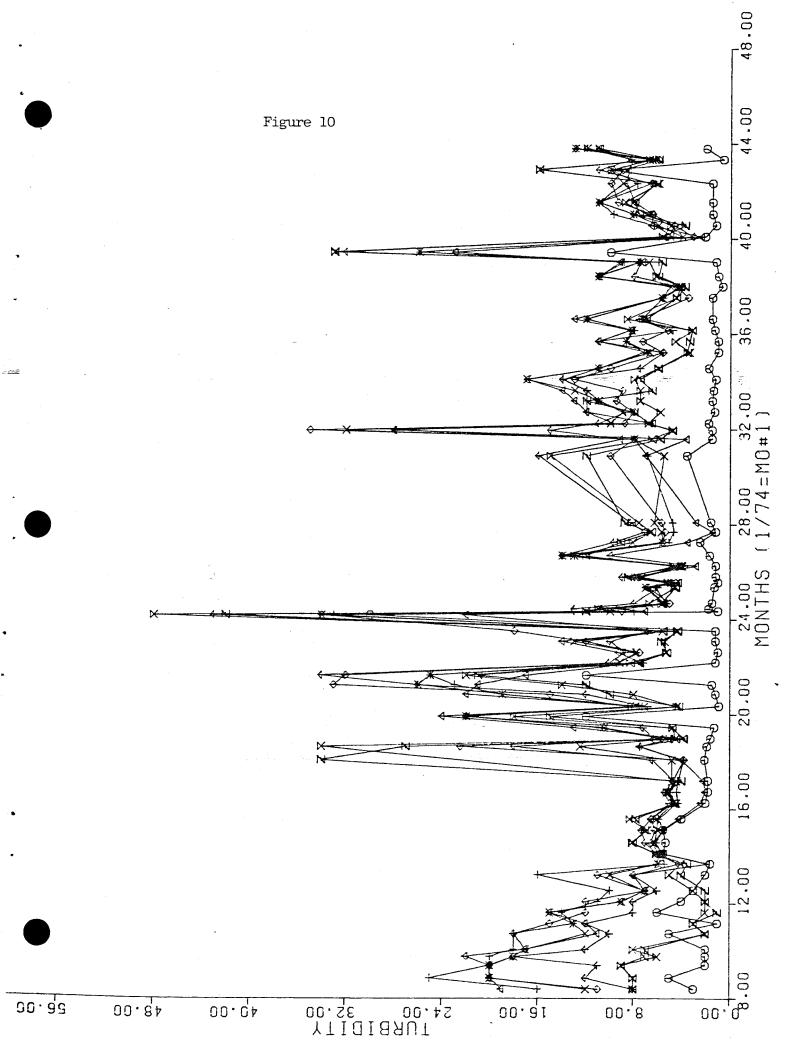


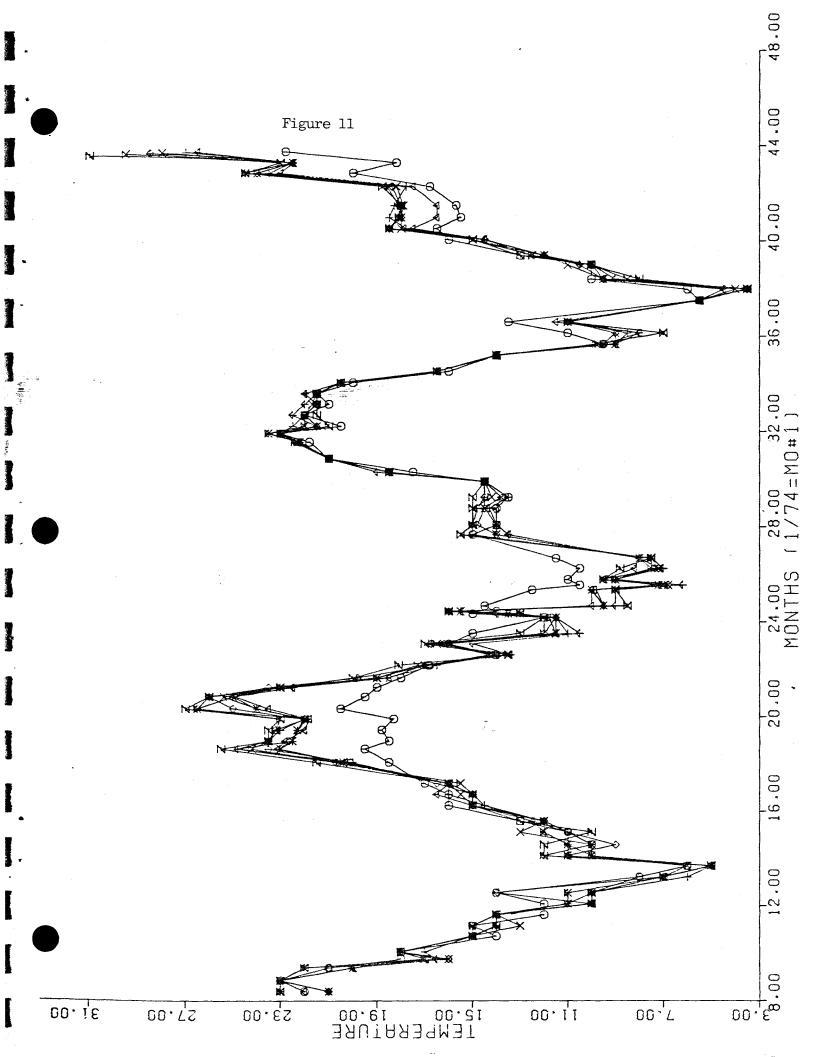












## CONCLUSIONS AND DISCUSSION

When the decision was made to move the channel of Little Sugar Creek, it was decided that some type of habitat replacement might soften the impact on the ecosystem and allow more rapid recovery of this system. The creek suffered problems, which affected the system, that were beyond the reach of the Arkansas Highway and Transportation Department.

Development along the creek banks included a camper parking area, a golf course, a driving range, and a recreation area. These areas all require regular maintenance and this activity includes fertilizing, some earthwork and dredging in the creek in an attempt to control flood problems, and obtain gravel. These factors must be kept in mind when considering the results of this project.

As a result of the activity along the creek, a system that was best for the prevailing conditions had developed. The areas of the creek immediately along the highway (the areas to be relocated) had been protected from total development by virtue of their proximity with the highway. These areas appeared to be "islands of nature" and any modifications needed to maintain the functioning of the ecosystem and not deteriorate the water quality.

A common and obvious trait of creeks and streams is that they rarely flow in a straight line. The meandering character of these streams provide them with a diversity of habitat, making it possible for many species of flora and fauna to exist. Bank stability and streamside vegetation also play important roles in habitat creation.

The portions of Little Sugar Creek that were being relocated

included two short meanders (totaling less than 700 feet) and one longer, relatively straight section of 2,200 feet. The alterations to the shorter sections simply involved replacing two narrow (approx. 20') meanders. New meanders were dug just outside the roadway fill area using a backhoe and a small bulldozer. The only vegetation that was taken was that which lay within the banks of the new creek channel. Because of the homogeneous substrate in the area, the character of the creek bed was not changed.

The long section presented more problems. This portion of the creek lay on the west side of the highway and contained only one gentle meander. Both banks were covered with dense vegetation for about 1500 feet. A golf green and a sand trap were located at the southwest portion of the channel to be relocated. In order to keep the channel the same length and to provide some diversity of flow to assist in system recovery, two meanders were incorporated in the new channel. The width and depth of the old channel were approximated in the new channel and large boulders which provided cover were transplanted to the new channel. Trees, of the same species located along the creek, were planted along the western bank in the area of the golf course to help replace some of the lost vegetation. A digger log was placed in the approximate location of a pool that existed in the old channel. This created and maintained another pool at an equivalent location in the newly constructed channel.

During construction of the new stream channel, a temporary bridge was constructed for the purpose of moving equipment across the channel without unnecessarily disturbing the creek's aquatic system by creating turbidity and increased sediment flow. The many trips that the

bulldozers and earth movers made across the creek had  $v_3$  tually no effect on water quality.

A Highway Department Maintenance Crew did the actual construction on the new creek channel. They were very careful  $t^{1}$  limit the movement of their equipment to the channel area so as not to destroy any surrounding habitat.

The new channel was dug leaving an earthen dam on ("<sup>b</sup> upstream portion. After digging the channel, the downstream side "as opened allowing water to enter the new channel so that an "agine in" process could begin. As various communities began to become established, fish were observed using this new area on frequent occasions. Streamside vegetation began to emerge and by four months the and around the new channel began to appear to be an integral part of the creek's ecosystem.

A storm washed out the upstream dam during mid-wint<sup>44</sup> and the creek flowed through both channels until the old channel was filled the next summer for road construction. The new channel was being utilized by most of the creek's inhabitants by this time <sup>nnd</sup> very little immediate effect was evident.

The most predominant immediate effect was the reduction of vegetation; however, most of the vegetation eliminated was n(t) at the edge of the new channel. This allowed the development of many species of insects and reduced a possible negative effect on the "verall productivity of the creek.

During the roadway construction many erosion control techniques were employed other than those commonly used. The most  $j^{\mu}$  portant of these were involved in the construction of bridge piers  $f^{\mu}r$  a small

bridge over the creek. After construction of coffer dams, pumps were placed in the dams and hoses were connected to the pumps. These hoses were of a length which permitted the murky water seeping in the dam to be pumped to a small reservoir on the side of the embankment above the creek. As the water overflowed, this reservoir ran down the embankment through several rows of hay bales and then eventually back into the creek. The water returning to the creek was relatively clear and turbidity was kept to a minimum.

Mammals, fish, invertebrates, plant communities, algae, and water chemistry all seemed to suffer only temporary effects of the highway construction during the course of this study. The construction of a new creek channel appeared to have less total effect on the ecosystem than the highway construction or the maintenance activities of the Bella Vista community.

After the highway was completed, the relocated creek areas once again appeared to be "islands of nature" in a developed area. The apparent lack of permanent or even long-term impact on the ecosystem was likely due to the very careful attention given to the creek during new channel construction and highway construction.

By constructing a new channel to provide flow diversity and diverse habitat taking care to minimize impacts of construction, leaving as much vegetation as possible, and planting additional vegetation where construction has reduced the number of plants streamside, it has been possible to provide transportation progress without the destruction and sterilizing effects of common channelization. It can be possible to proceed with a project, highway, or otherwise if as much care and

attention are given to the surrounding ecosystem as is given to the plans for progress. Ruth Patrick stated in the Highway Research Board, Special Report 138, titled <u>Effects of Channelization on the Aquatic</u> <u>Life of Streams</u>, "If man is going to interfer and modify natural waterways, he should design his alterations to maintain the functioning of the aquatic ecosystem that makes possible the continuance of a stream's high water quality".

## LITERATURE CITED

- Arend, J. L., and O. Julander. 1948. Oak Sites in the Arkansas Ozarks. Ark. Agri. Exp. Sta. Bul. 484. University of Arkansas. Fayetteville.
- Branner, John C. 1891. Preface to the annual report. Arkansas Geological Survey for 1889. pp. 1-19.
- Bullington, Edwin H. 1962. The Vegetation of Devil's Den State Park, Washington County, Arkansas. Master's Thesis. University of Arkansas.
- Burt, W. H. and R. P. Grossenheider. 1976. A Field Guide to the Mammals. 3rd edition. Houghton Mifflin Co. Boston. 288 pp.
- Dale, Edward E., Jr. (Project Director). 1974. Environmental Evaluation Report on the Big Mulberry Creek Basin in Franklin, Madison, Newton, Johnson, and Crawford Counties, Arkansas. WRRC Publ. No. 21. University of Arkansas.
- Dale, Edward E., Jr., and T. M. Fullerton. 1963. Final Report on Ecological Investigations of Existing Vegetation in the Pre-Impoundment and Watershed Area of Beaver Lake. Bureau of Sports Fisheries and Wildlife, United States Department of the Interior and the University of Arkansas.
- Patrick, Ruth. 1973. Effects of channelization on the aquatic life of streams. Highway Research Board. Special Report 138. pp. 150-154.
- Phillips, E. A. 1959. Methods of Vegetation Study. Henry Holt and Company. New York.
- Turner, L. M. 1935. Notes on the Forests Types of Northwestern Arkansas. Amer. Midl. Nat. 16: 417-421.
- Youree, John T. 1969. The Vegetation and Soils of Selected Sites Near Lake Wedington, Arkansas. Master's Thesis. University of Arkansas.
- Van Kirk, Robert R. 1962. Some ecological and physical aspects of a cool water stream in Northwestern Arkansas with special reference to trout production. Unpublished Master's Thesis, University of Arkansas. 56 pp.
- White, E. C. and R. E. Tyler. 1977. An inventory of the mammals of Little Sugar Creek. An initial report for Highway Research Project #42.